



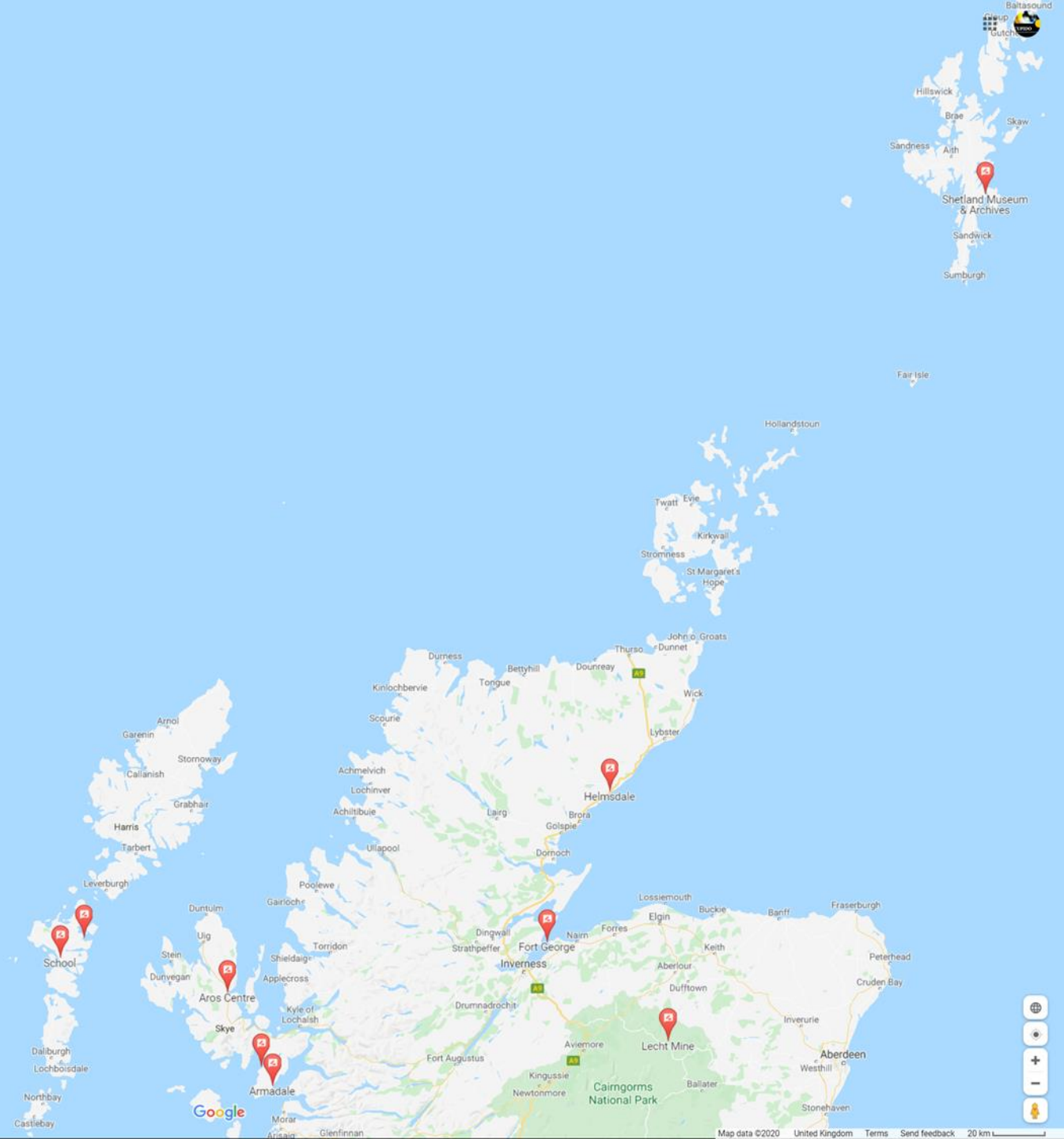
Virtual Tours

How to make Heritage
Journeys

Click to go to the
Virtual Tour

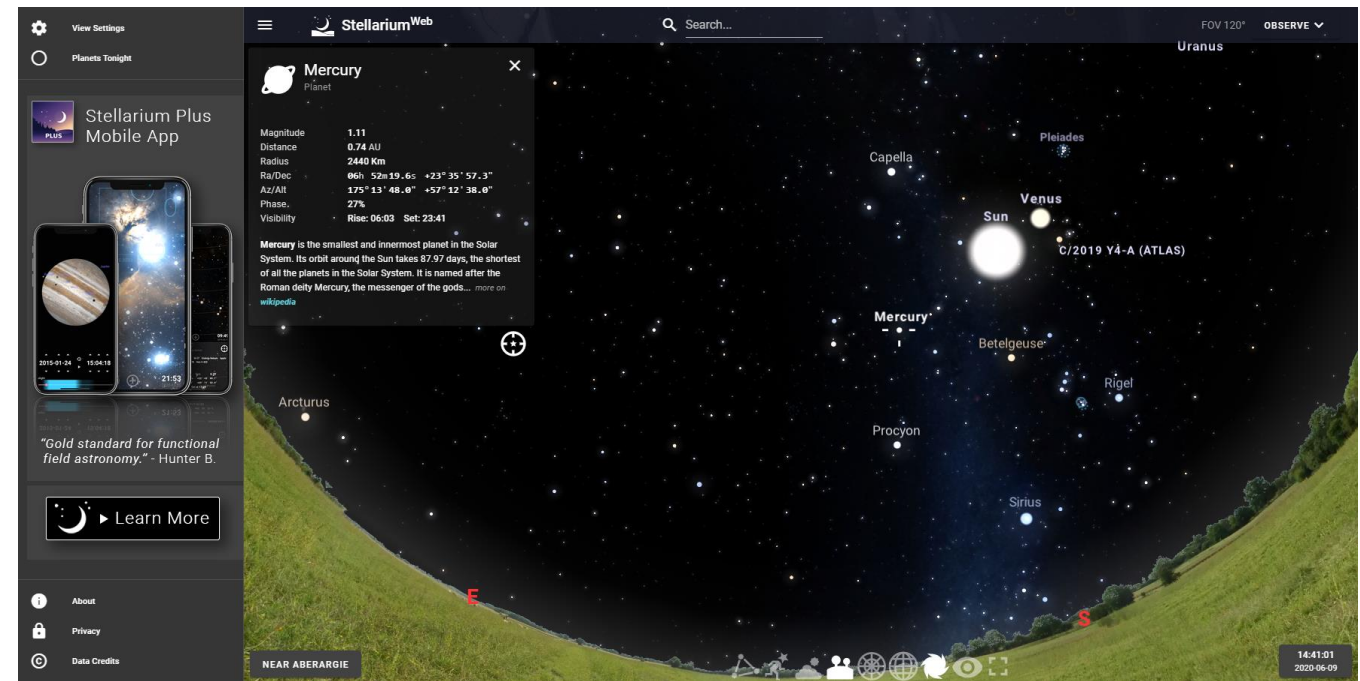
Overview

- **Motivation and history**
- Mapping, visualisation and heritage
- Google Maps: Connecting
- Google Maps: Contributions
- Google Your Places
- Street View
- Openstreet maps
- Virtual Museum



Why Maps?

- Fundamental way we understand the world around us
- Easy for spatial understanding
- Gives context to and can relate multiple items together on a single platform
- Land, sea and sky





Muhammad al-Idrisi's *Tabula Rogeriana* (1154)

Carte Figurative des pertes successives en hommes de l'Armée Française dans la campagne de Russie 1812-1813.

Dressée par M. Minard, Inspecteur Général des Ponts et Chaussées en retraite Paris, le 20 Novembre 1869

Les nombres d'hommes présents sont représentés par les largeurs des zones colorées à raison d'un millimètre pour dix mille hommes; ils sont de plus écrits en travers des zones. Le rouge désigne les hommes qui ont été en Russie, le noir ceux qui en sont sortis. — Les renseignements qui ont servi à dresser la carte ont été puisés dans les ouvrages de M. M. Chiers, de L'égur, de Fezensac, de Chambray et le journal inédit de Jacob, pharmacien de l'Armée depuis le 28 Octobre. Pour mieux faire juger à l'œil la diminution de l'armée, j'ai supposé que les corps du Prince Jérôme et du Maréchal Davout qui avaient été détachés sur Minsk et Mohilow et qui rejoindront Orscha et Witebsk, avaient toujours marché avec l'armée.

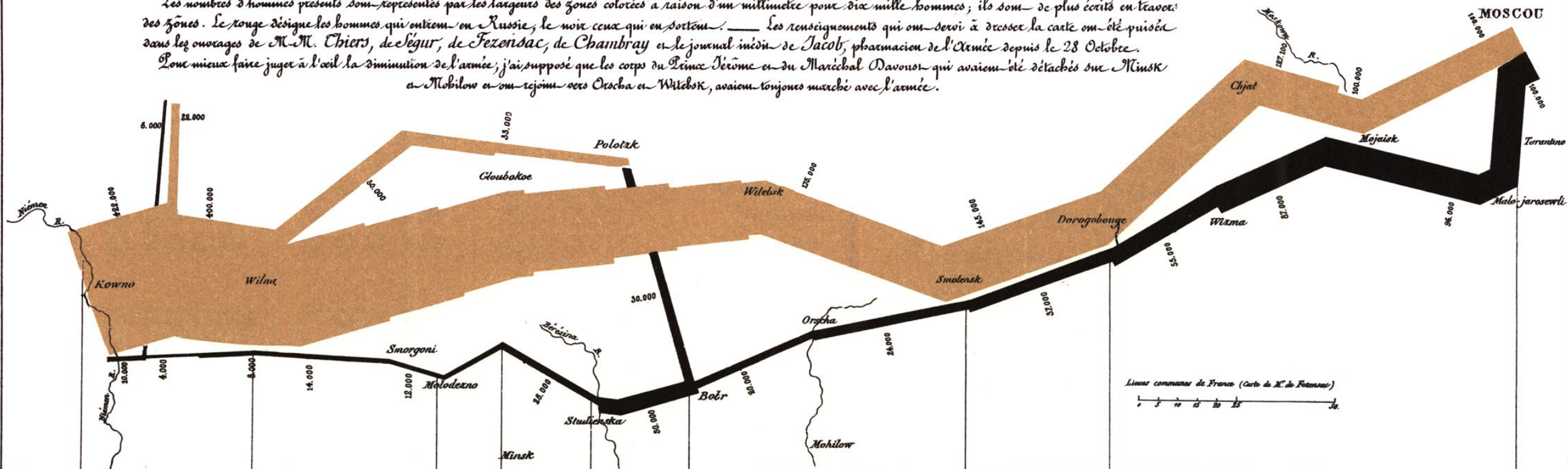



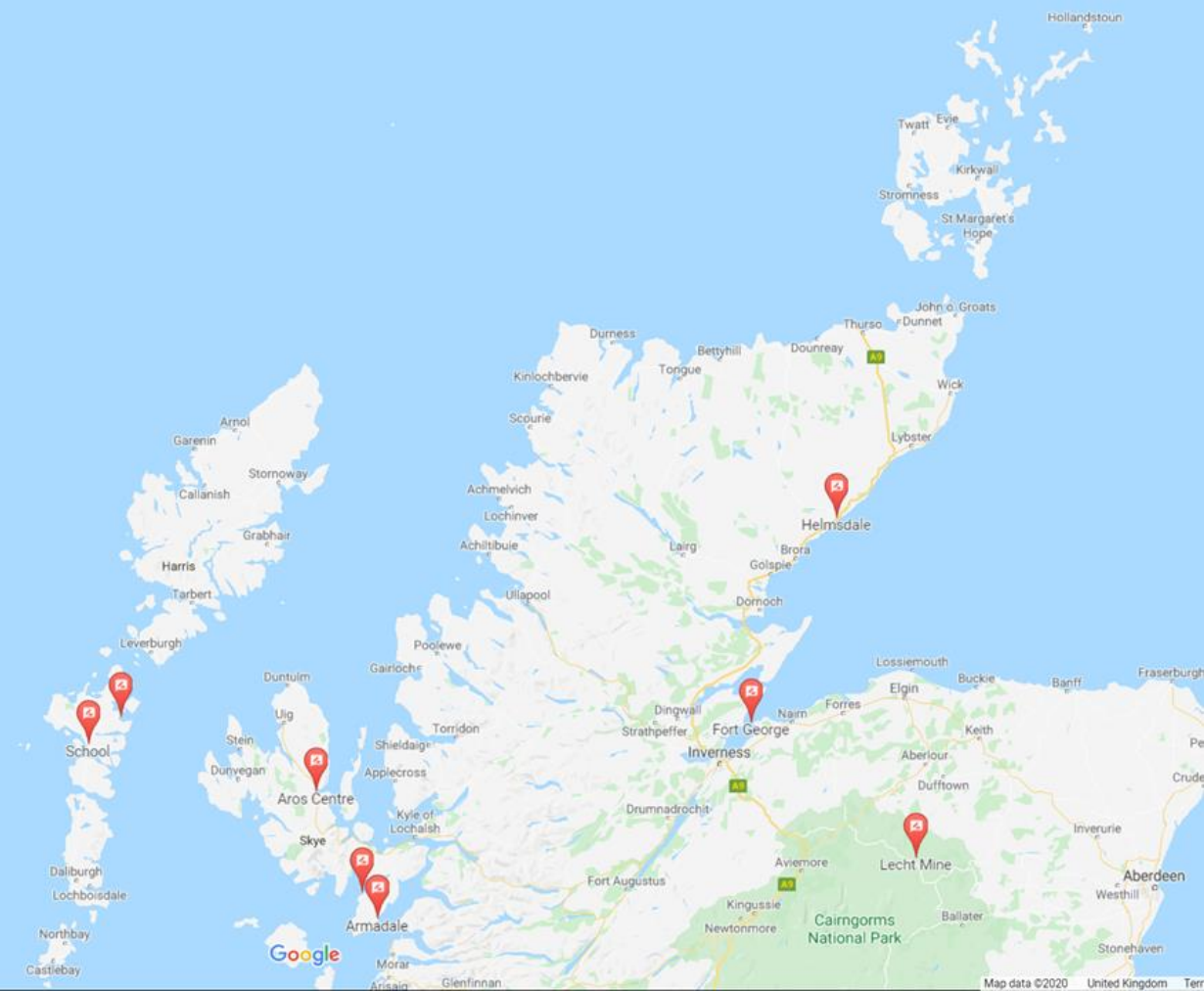
TABLEAU GRAPHIQUE de la température en degrés du thermomètre de Réaumur au dessous de zéro.



Les Cosaques passent au galop le Niemen, gelé.

Overview

- Motivation and history
- **Mapping, visualisation and heritage**
- Google Maps: Connecting
- Google Maps: Contributions
- Google Your Places
- Street View
- Openstreet maps
- Virtual Museum



Heritage, History and Maps

- Lends itself perfectly for the digital domain
 - Explore, watch, listen, interact
 - Link engaging media to relevant locations and take people on virtual journeys
- Local experts can add to well-known platforms
 - Active, reactive and informed
- Use data held within museum collections as databases for new maps
 - OpenStreetView – open source

Interactive Map

Search the List

Search

By Properties

By States Parties

By Regions

More ...

☐ Danger Site

☐ Delisted

☐ Transboundary Site

☐ Nomination file

☐ Historical Description

Protections by other conservation instruments

Programme/Convention

Element

Keywords

Dates

Year Inscribed

Themes

☒ All

☐ Cities

☐ Cultural Landscape

☐ Forest

☐ Marine & coastal

☐ Earthen Architecture

Criteria

☒ with ☐ only with

Cultural Criteria:

☐ ☐ ☐ ☐ ☐ ☐

i ii iii iv v vi

Natural Criteria:

☐ ☐ ☐ ☐

vii viii ix x

Category

☒ All

☐ Cultural

☐ Natural

☐ Mixed

Media

☒ All

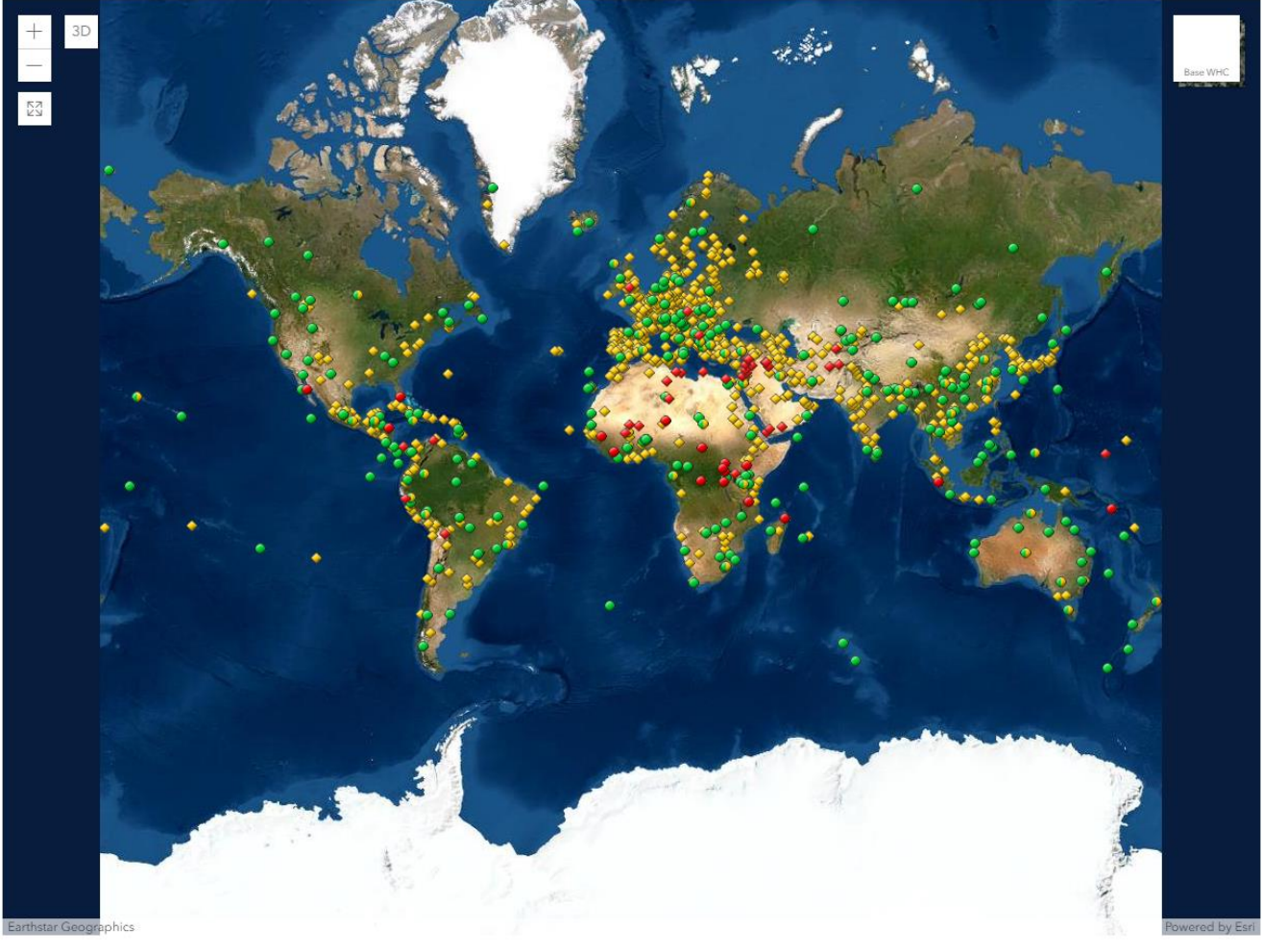
☐ With videos

☐ With photo gallery

+

3D

52 23



Base WHC

Earthstar Geographics

Powered by Esri

<https://whc.unesco.org/en/interactive-map/>

Select a category:

Select a map series:

[Zoom to extent](#)

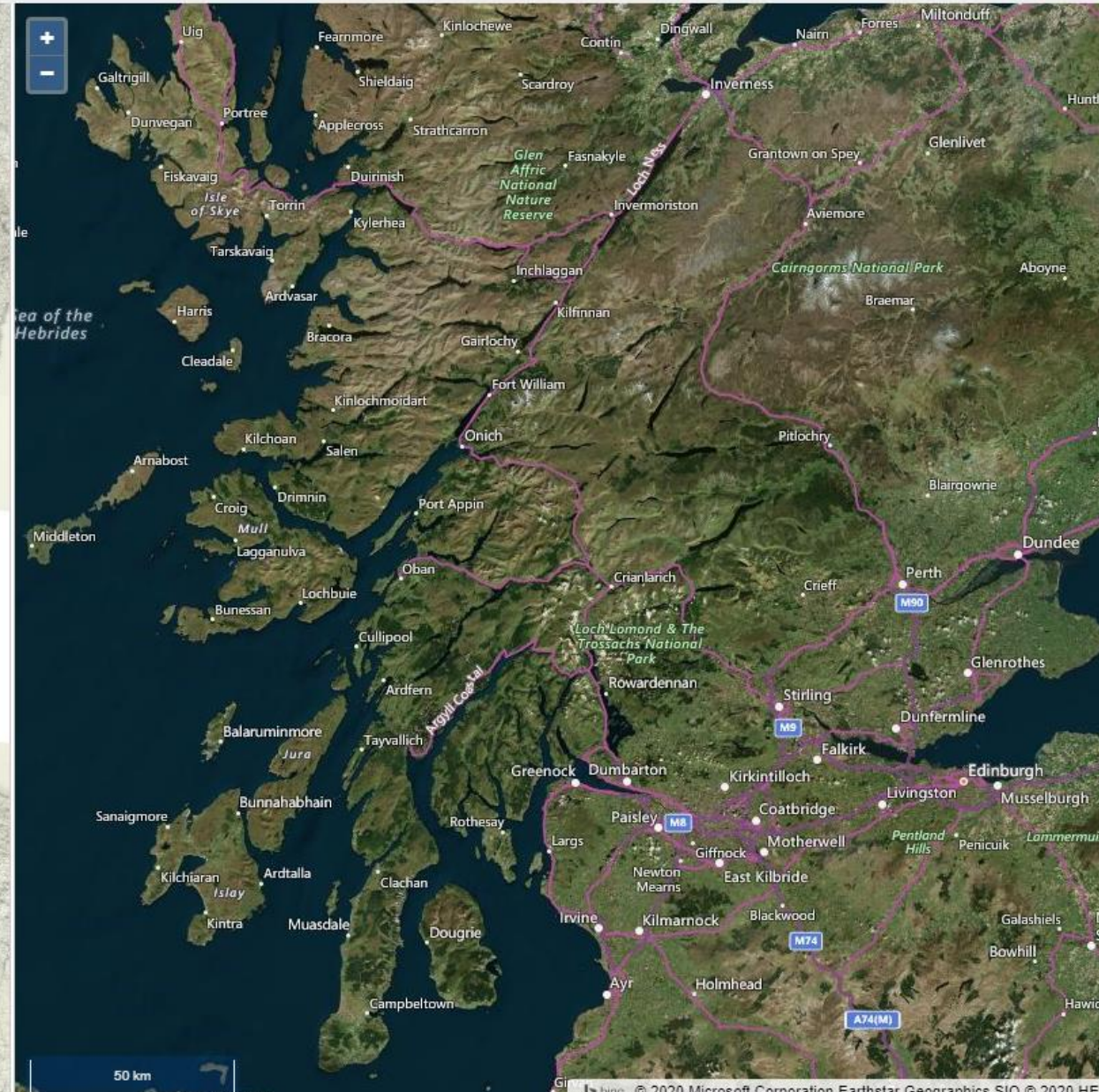


<https://maps.nls.uk/>

1. Select a category:

2. Select a map series:

[Zoom](#)



Edward Colston Bristol Statue



Statue of Edward Colston

3.2 ★★★★★ (24)


Permanently closed

- Directions
- Save
- Nearby
- Send to your phone
- Share

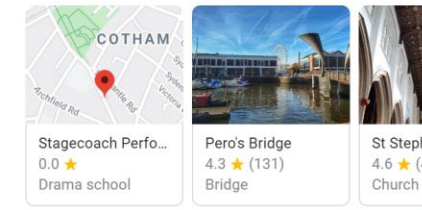
- Colston Ave, Bristol BS1 4TB
- FC22+2J Bristol
- Permanently closed
- Claim this business
- Add a label

Suggest an edit

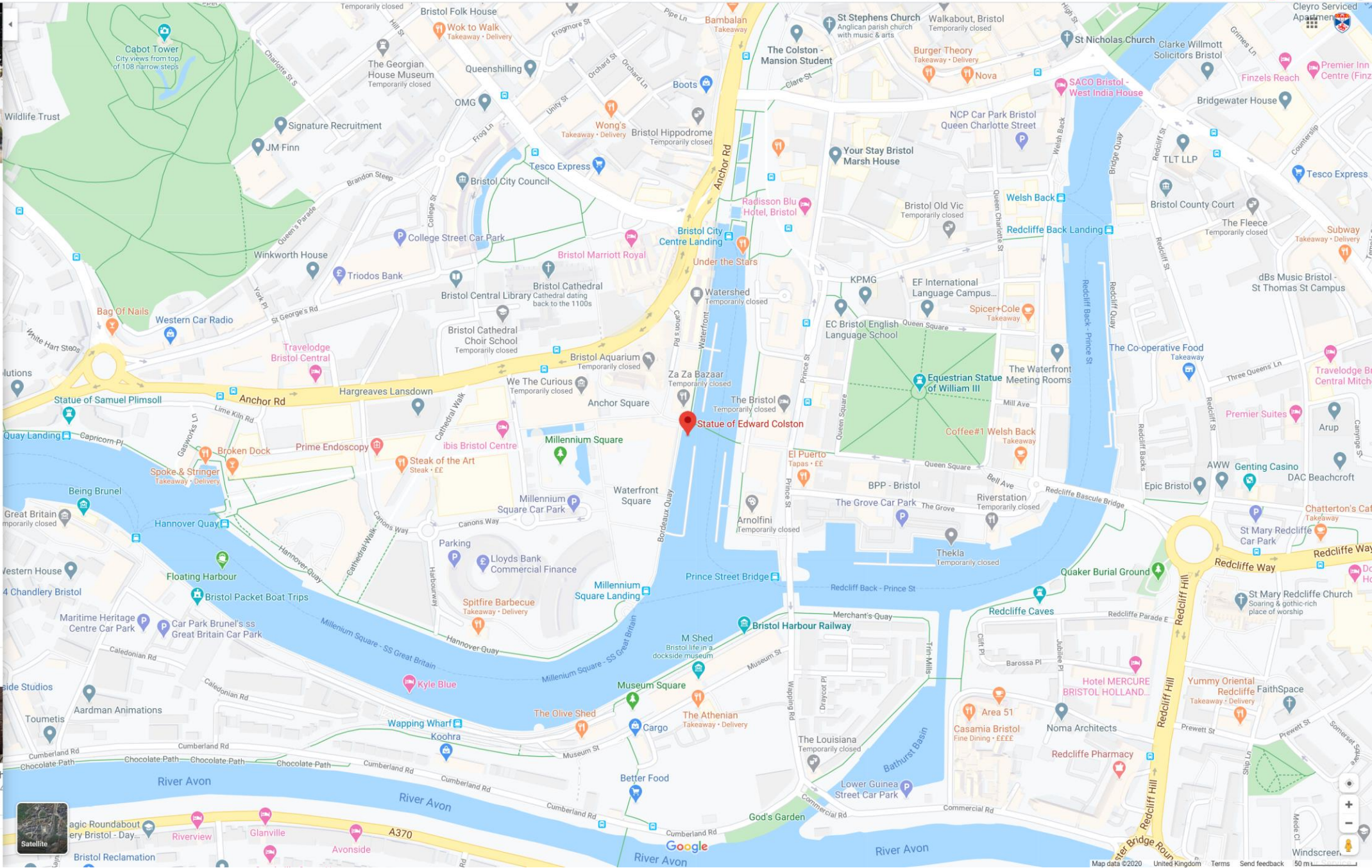
Photos



People also search for



About this data





Edward Colston Bristol Statue



Statue of Edward Colston

3.2 ★★★★★ (24)

Permanently closed



Directions



Save



Nearby



Send to your
phone



Share



Colston Ave, Bristol BS1 4TB



FC22+2J Bristol



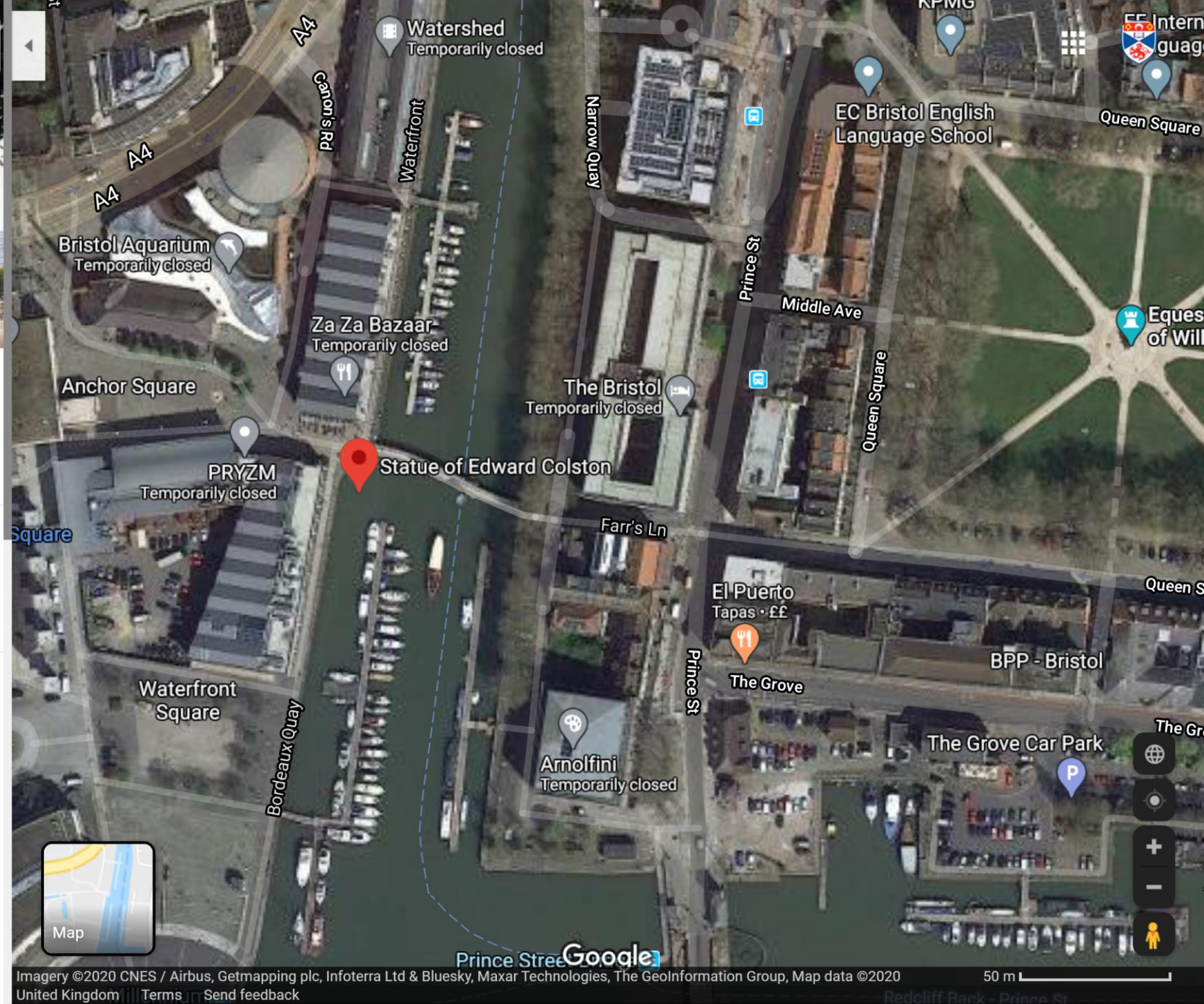
Permanently closed

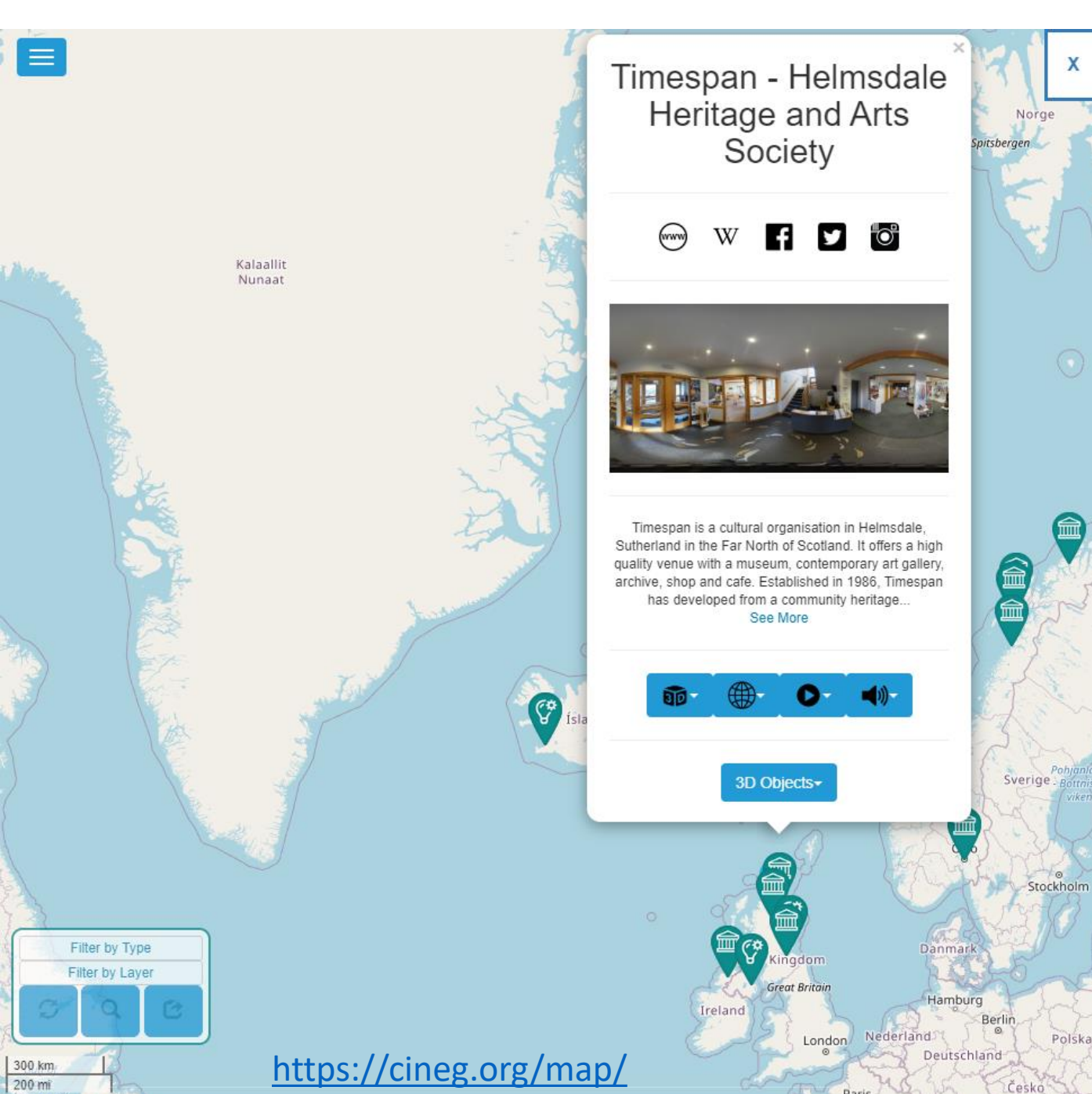


Claim this business








Add a label






A map of Europe showing various cultural heritage markers. The map includes labels for countries like Norge, Spitsbergen, Kalaallit Nunaat, Sverige, Danmark, Polen, and others. A pop-up window for 'Timespan - Helmsdale Heritage and Arts Society' is displayed over the map. The pop-up contains a title, social media icons, a photo of the interior of the society, a description, and a 'See More' link. A '3D Objects' button is also visible. In the bottom left corner, there are filters for 'Filter by Type' and 'Filter by Layer', and a scale bar showing 300 km and 200 mi.





Timespan - Helmsdale Heritage and Arts Society





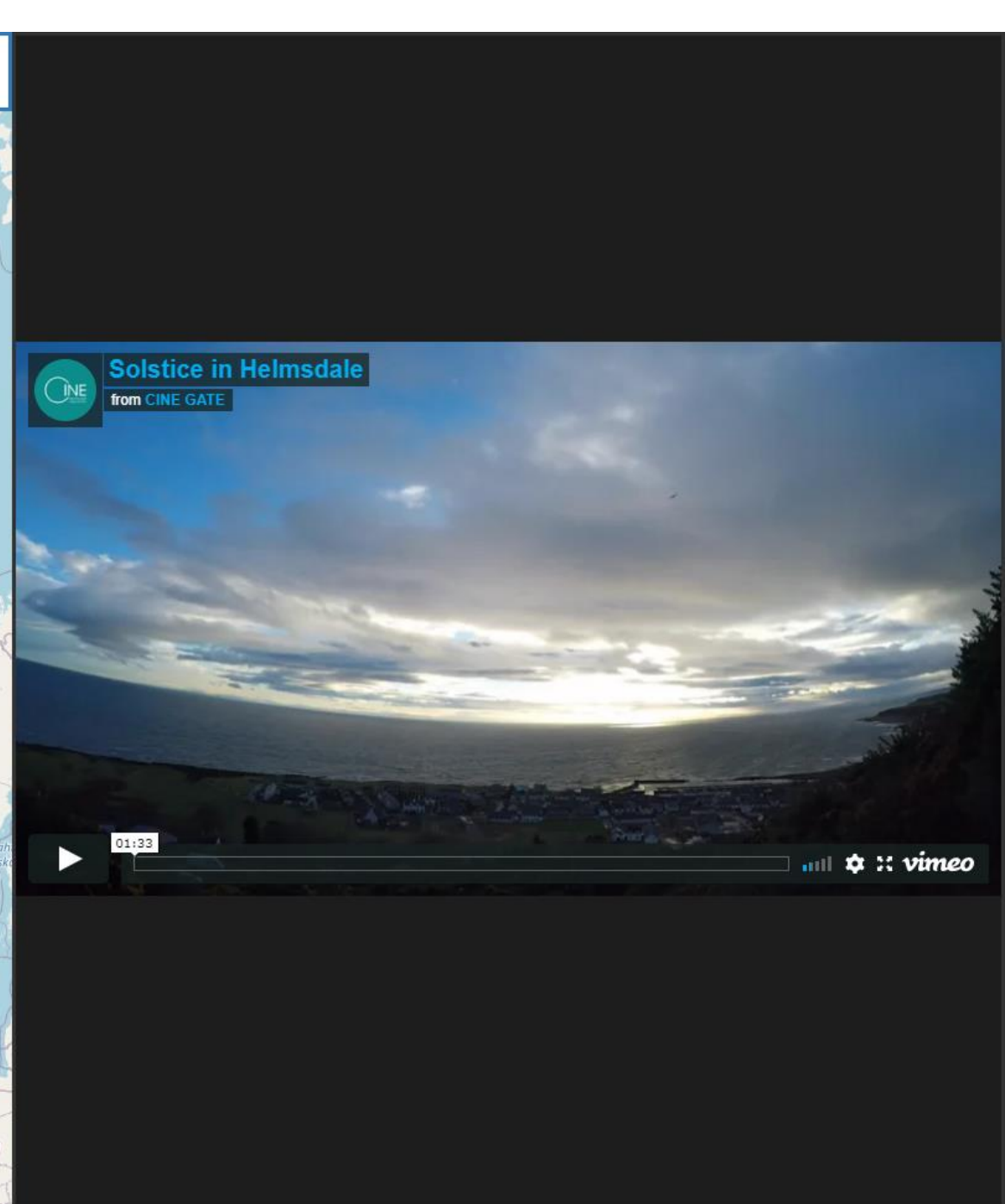
Timespan is a cultural organisation in Helmsdale, Sutherland in the Far North of Scotland. It offers a high quality venue with a museum, contemporary art gallery, archive, shop and cafe. Established in 1986, Timespan has developed from a community heritage...

[See More](#)



3D Objects

<https://cineg.org/map/>








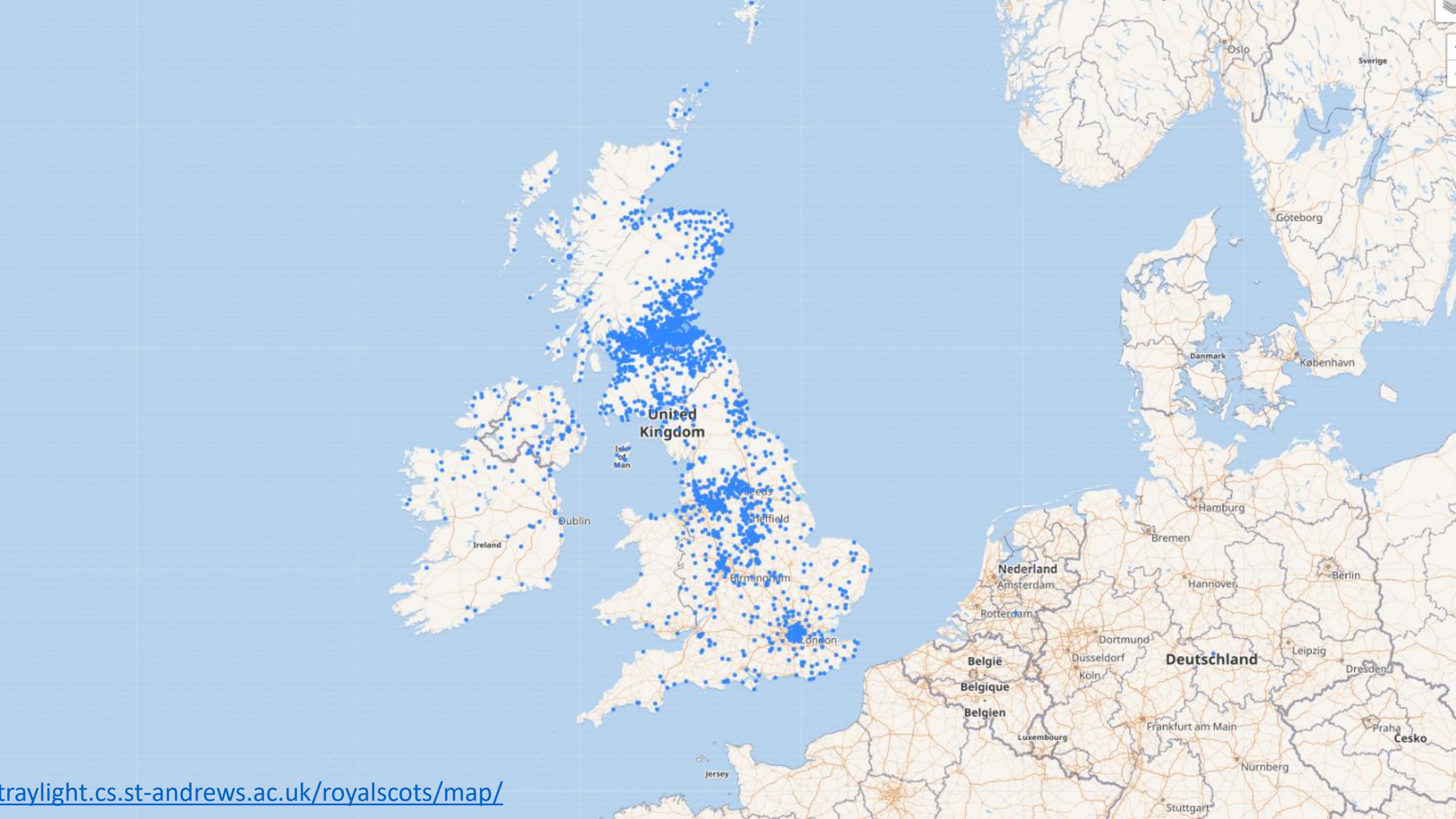
A video player showing a sunset over a coastal town. The video is titled 'Solstice in Helmsdale' and is from CINE GATE. The player includes a play button, a progress bar, and a volume icon. The Vimeo logo is visible in the bottom right corner.

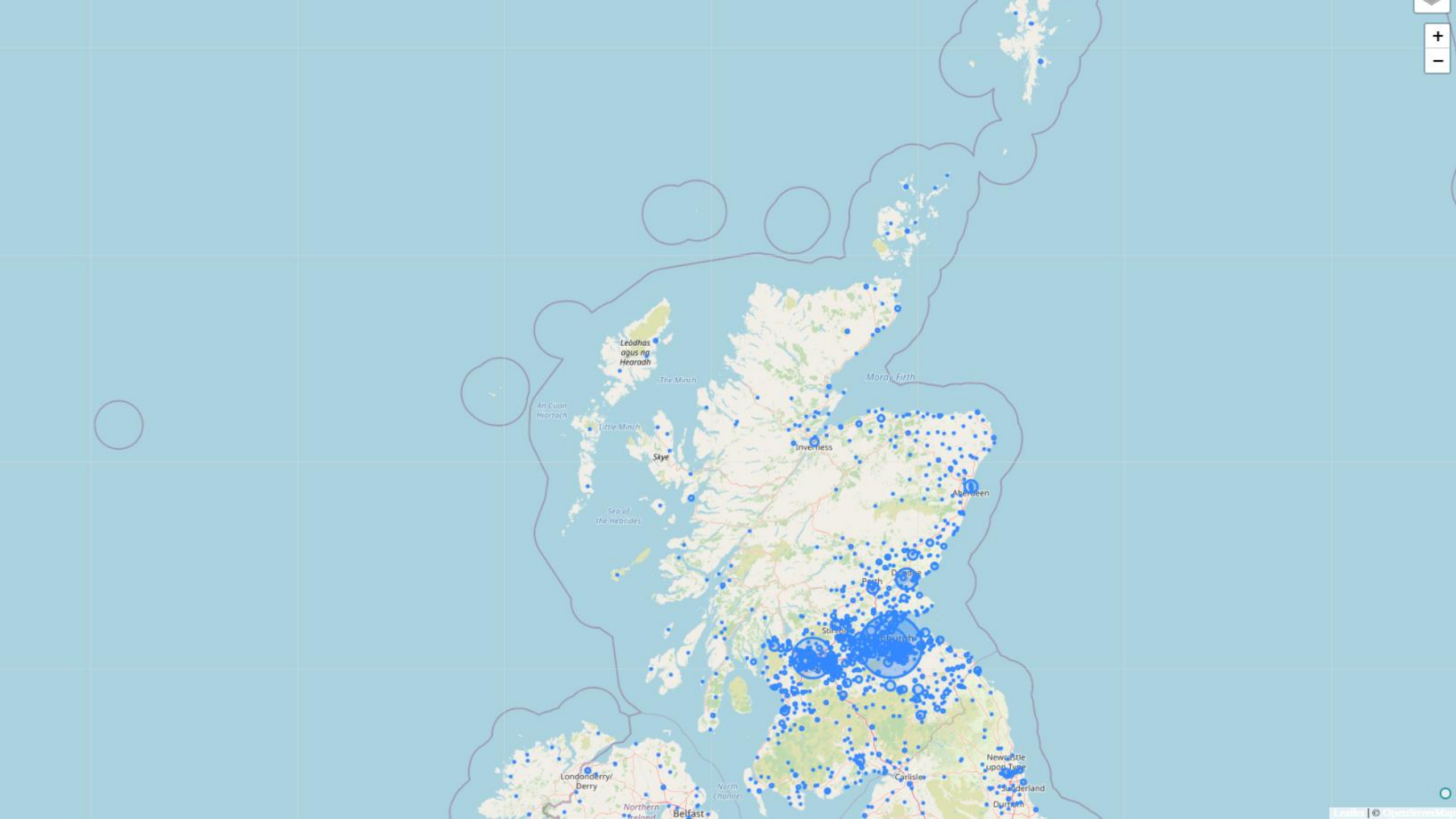
Solstice in Helmsdale

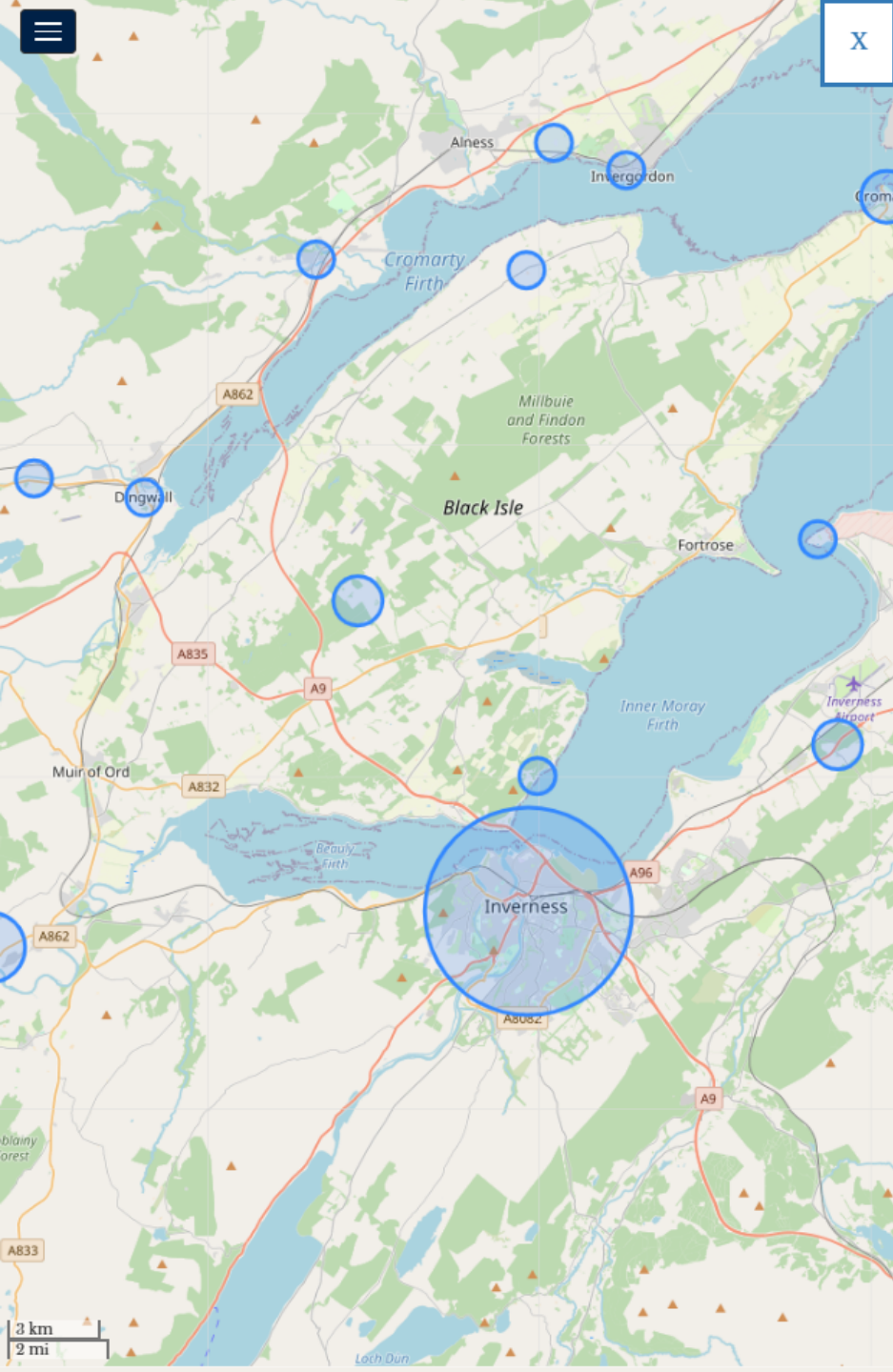
from CINE GATE

01:33





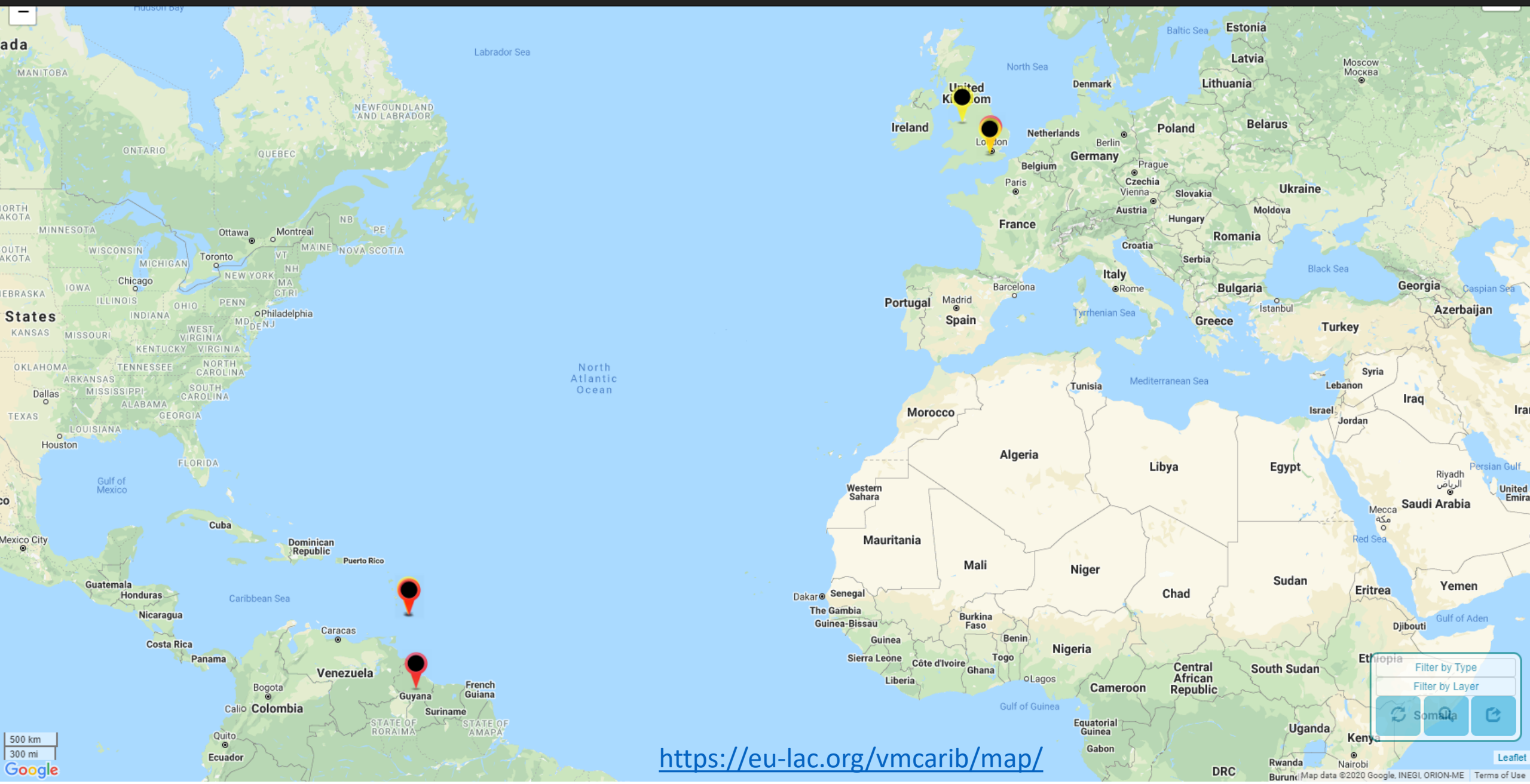




UIN	Name	Rank	Service No	Place of Birth	Battalion	Date of Death	Additional Information
964	BOYD, Adam	Pte.	34032	Inverness	15th Bn	28/04/1917	CWGC Link
1502	CAMPBELL, Donald	Pte.	8493	Inverness	1st Bn	23/05/1915	CWGC Link
1564	CAMPBELL, William Grant	Pte.	18213	Inverness	12th Bn	15/07/1916	CWGC Link
1631	CARSE, Finlay	Pte.	16540	Inverness	11th Bn	12/10/1917	CWGC Link
1738	CHISHOLM, Roderick	L/Cpl.	11396	Inverness	2nd Bn	13/09/1914	Text CWGC Link
2366	DALLAS, Alexander	L/Cpl.	31873	Inverness	16th Bn	22/10/1917	Text CWGC Link
3132	FALCONER, Thomas Nicol	Pte.	11494	Inverness	11th Bn	04/07/1916	CWGC Link
3377	FORBES, William	Pte.	3205	Inverness	5th Bn	28/06/1915	CWGC Link Image
3494	FRASER, Malcolm John	Cpl.	20286	Inverness	12th Bn	05/06/1917	CWGC Link
3502	FRASER, Simon Sinclair	Pte.	3436	Inverness	9th Bn	23/07/1916	CWGC Link
3512	FRASER, William Murdoch	Sgt.	51459	Inverness	2nd Bn	24/09/1918	Text CWGC Link M.M.
3777	GLASS, George Dunnett	Sgt.	3264	Inverness	11th Bn	28/12/1914	CWGC Link
3909	GRAHAM, William	Pte.	22801	Inverness	11th Bn	25/03/1916	CWGC Link
3937	GRANT, Hugh Mackintosh	Pte.	2168	Inverness	4th Bn	28/06/1915	CWGC Link
4175	HALLSWORTH, James McD.	Pte.	48672	Inverness	9th Bn	17/07/1918	CWGC Link
4682	HORNE, Andrew	Pte.	39646	Inverness	12th Bn	12/04/1917	Text CWGC Link
5484	LANGLEY, John	Pte.	40982	Inverness	17th Bn	30/09/1918	CWGC Link
5871	MACDONALD, John S.	Pte.	16930	Inverness	13th Bn	27/04/1916	CWGC Link
5916	MacKAY, Christopher	Pte.	21104	Inverness	12th Bn	25/09/1915	CWGC Link
5990	MacLENNAN, Roderick	L/Cpl.	1834	Inverness	9th Bn	09/05/1915	CWGC Link
6285	McARTHUR, Robert Mercer	Sgt.	250153	Inverness	5/6th Bn	01/03/1918	CWGC Link D.C.M.
6295	McBEAN, Donald Alexander	Pte.	29740	Inverness	15th Bn	06/04/1917	CWGC Link
6624	McGREGOR, John	Pte.	41501	Inverness	16th Bn	16/04/1918	Text CWGC Link
6785	McKENZIE, Neil	Pte.	30331	Inverness	15th Bn	30/07/1916	CWGC Link
6792	McKENZIE, William	Pte.	8812	Inverness	2nd Bn	15/09/1914	CWGC Link

Creative Commons Licence

This work is licensed under a [Creative Commons Attribution-NonCommercial-NoDerivatives 4.0 International License](#).



1 km

1 mi

Google

Brian Batson

Story

0:04 / 1:30

Just a quick intro as to why we migrated to Barbados due to post economic conditions in Guyana. again I was very young so I could only go off of what my mother told me as a child. All I know for sure is that she wouldn't have left Guyana unless it was esse...

Navigate to Origin

Navigate to Destination

Filter by Type

Filter by Layer

Map data ©2020

Terms of Use

A map of Barbados with a story overlay for Brian Batson. The map shows various parishes and towns, with a yellow pin marking the location of the story. The story overlay includes a video player showing a man speaking, a text description, and navigation buttons. The map interface includes a search bar, a filter menu, and a scale bar.

Museums EULAC

Local Guide · Level 6

3,985 points >

1,500 3,500 5,000

CONTRIBUTE REVIEWS **PHOTOS** EDITS

752 272,688 Date ▾

Barbados Museum & Historical Society

Dalkeith Rd, Bridgetown, Barbados

116

St Abb's Head

Eyemouth TD14 5QG

154

135 544

Museo Histórico y Antropológico Maurice van de Maele

Museums EULAC

Video - Apr 2020

0:07 0:36

This project has received funding from the European Union's Horizon 2020 Research and Innovation programme under grant agreement No 893665

Google

Image capture: Apr 2020 Contact may be subject to copyright Picasa United Kingdom Terms Report a problem

Museums EULAC

Local Guide · Level 6

3,985 points >

1,500

3,500

5,000

CONTRIBUTE

REVIEWS

PHOTOS

EDITS

752


272,688

Date ▾

Barbados Museum & Historical Society

Dalkeith Rd, Bridgetown, Barbados


116




St Abb's Head

Eyemouth TD14 5QG


154



135




544

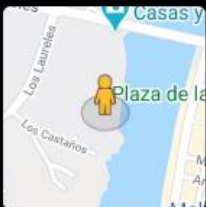


Museo Histórico y Antropológico Maurice van de Maele

Museums EULAC

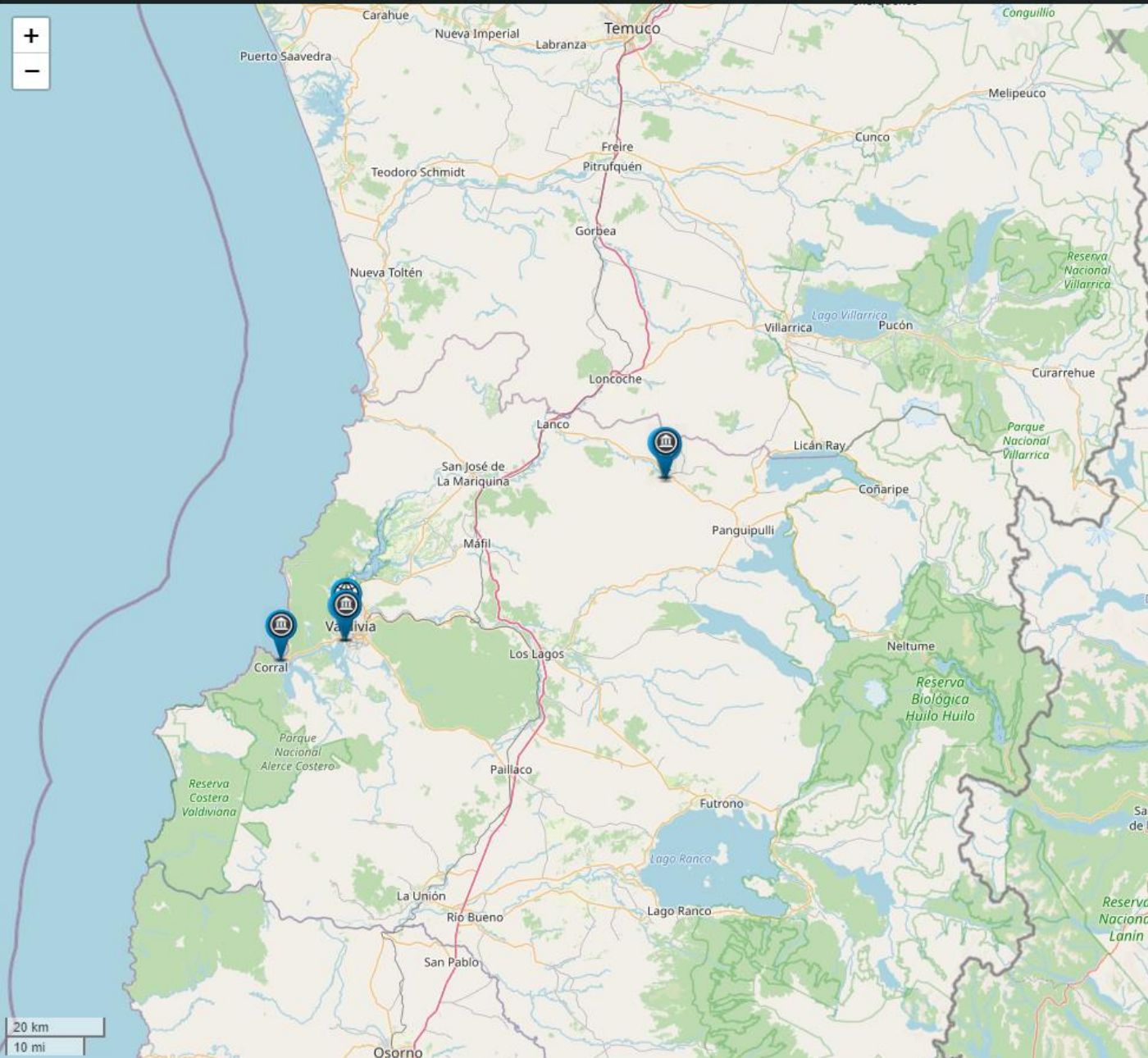
Photo · Apr 2020





Google

Image capture: Mar 2017 Images may be subject to copyright. Picasa United Kingdom Terms Report a problem



Jarro Valdivia / Metawe - Valdivian Jug
by EU-LAC-3D



This project
Research a



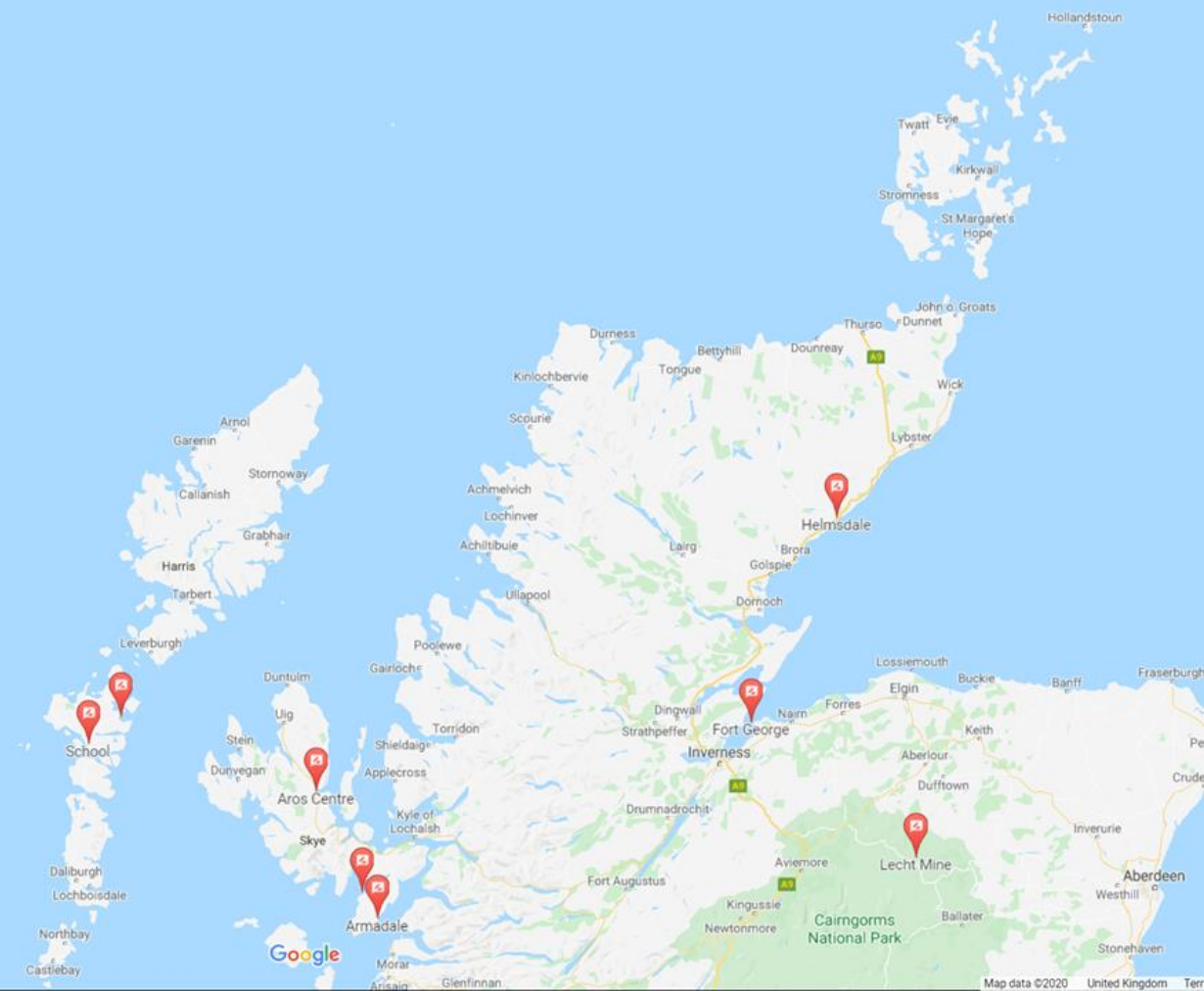
<https://eu-lac.org/map/>

Overview

- Motivation and history
- Mapping, visualisation and heritage
- **Google Maps: Connecting**
- Google Maps: Contributions
- Google Your Places
- Street View
- Openstreet maps
- Virtual Museum



St Kilda World Heritage Site



Get a Gmail account

Google

Create your Google Account

Continue to Gmail

First name: Last name:

Username: @gmail.com

You can use letters, numbers & periods

Password: Confirm:

Use 8 or more characters with a mix of letters, numbers & symbols

[Sign in instead](#) [Next](#)

English (United Kingdom) Help Privacy Terms

Google

Welcome to Google

mymuseum64@gmail.com

Phone number (optional):

We'll use your number for account security. It won't be visible to others.

Recovery email address (optional):

We'll use it to keep your account secure

Day: Month: Year:

Your date of birth

Gender:

[Why we ask for this information](#)

[Back](#) [Next](#)

Google

Verifying your phone number

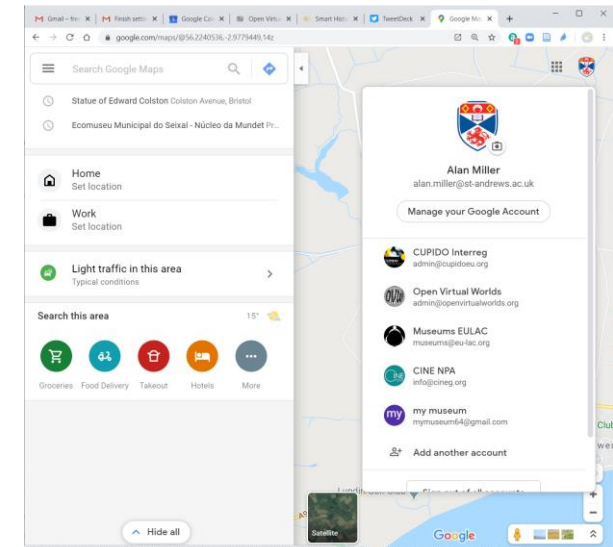
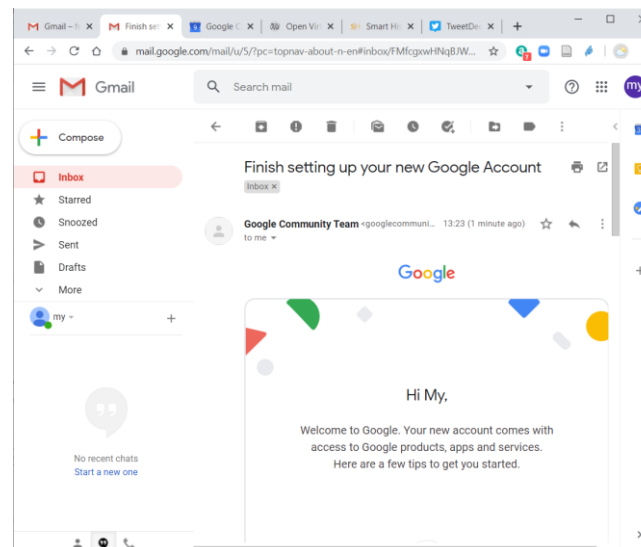
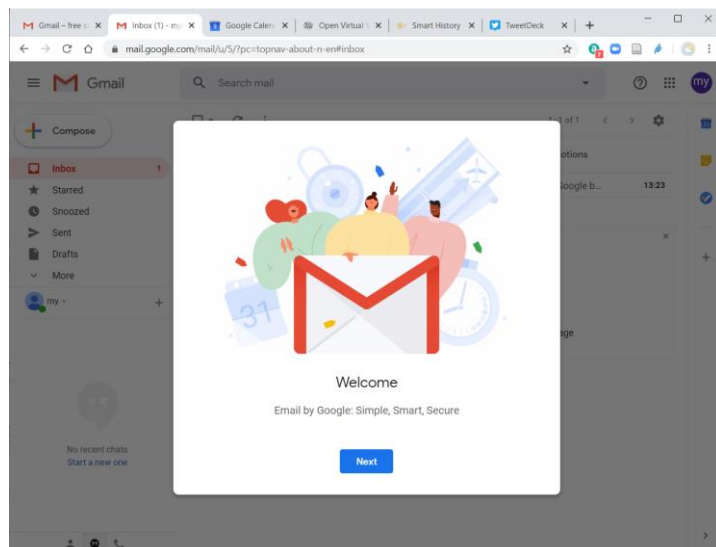
To make sure that this number is yours, Google will send you a text message with a 6-digit verification code. Standard rates apply.

Phone number:

Enter verification code:

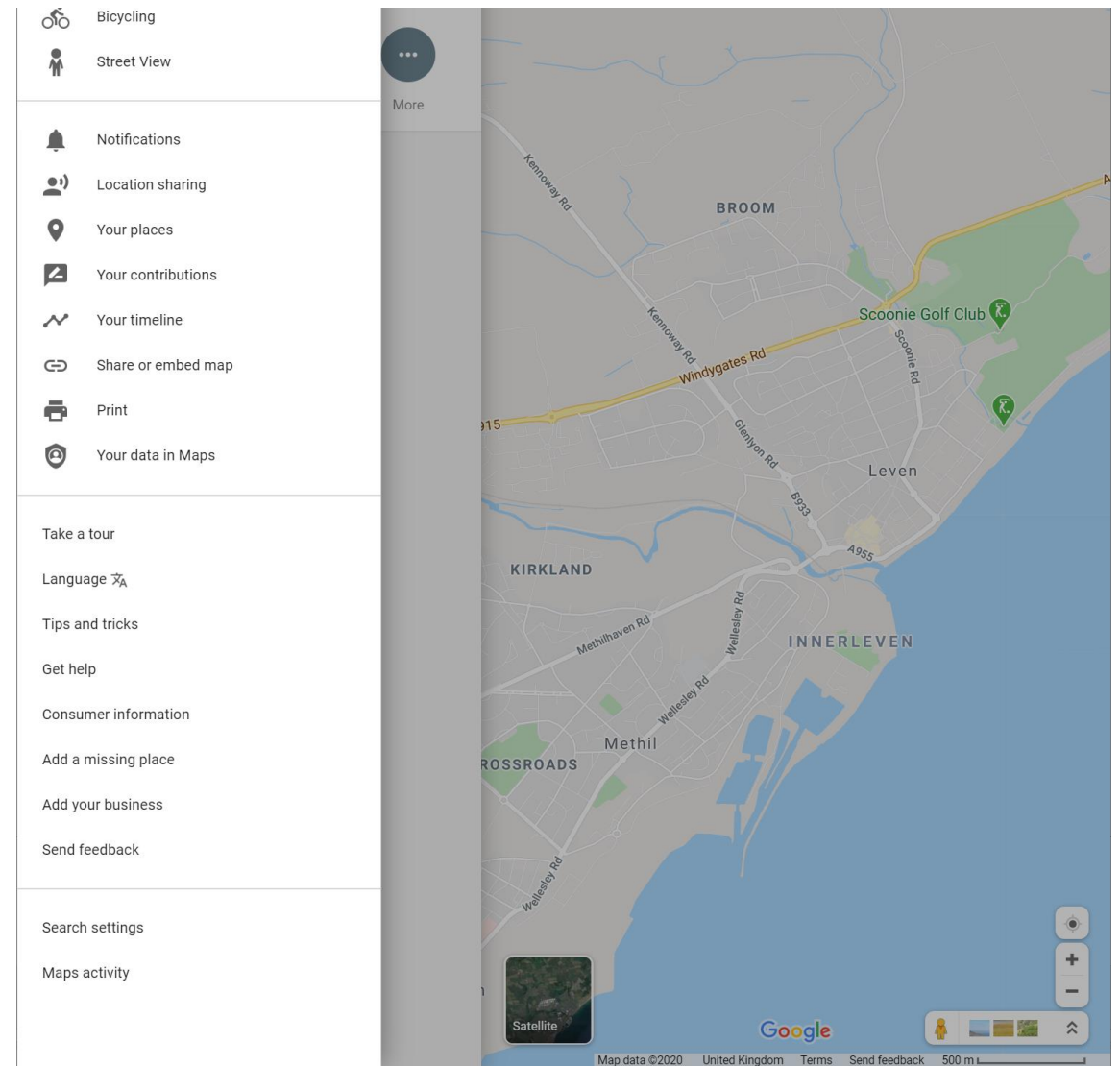
[Back](#) [Verify](#)

English (United Kingdom) Help Privacy Terms

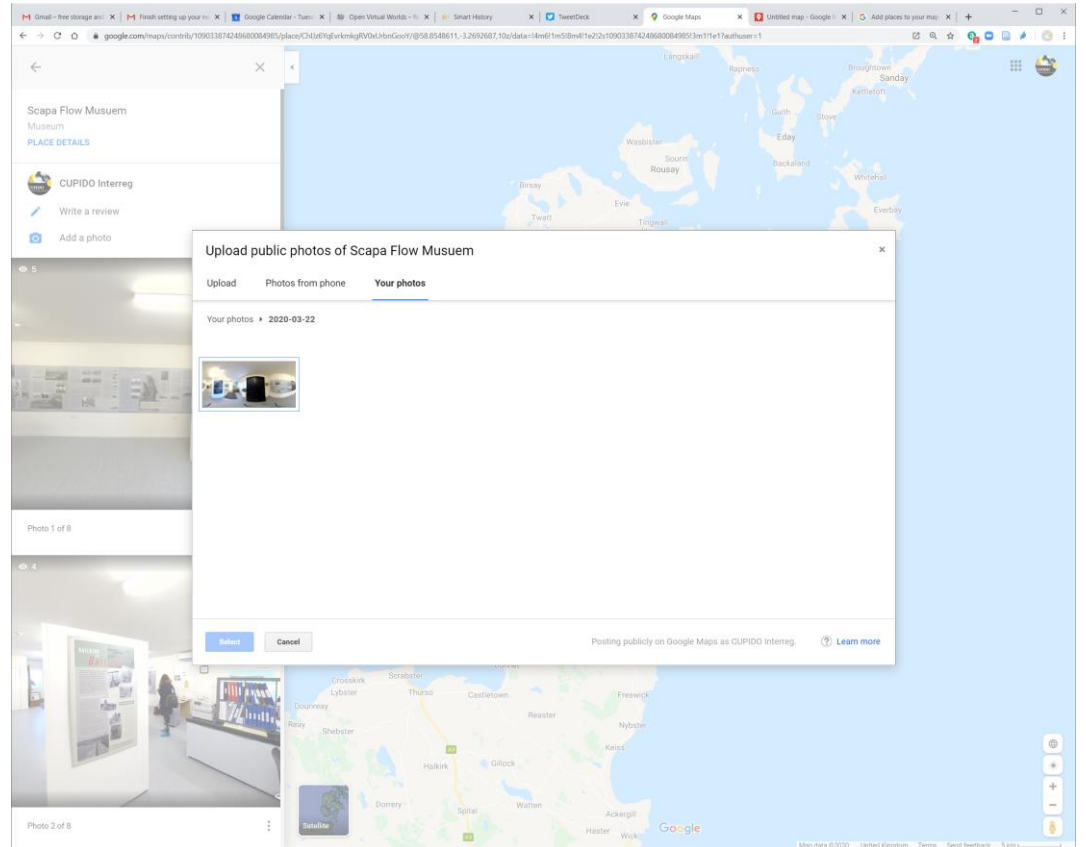
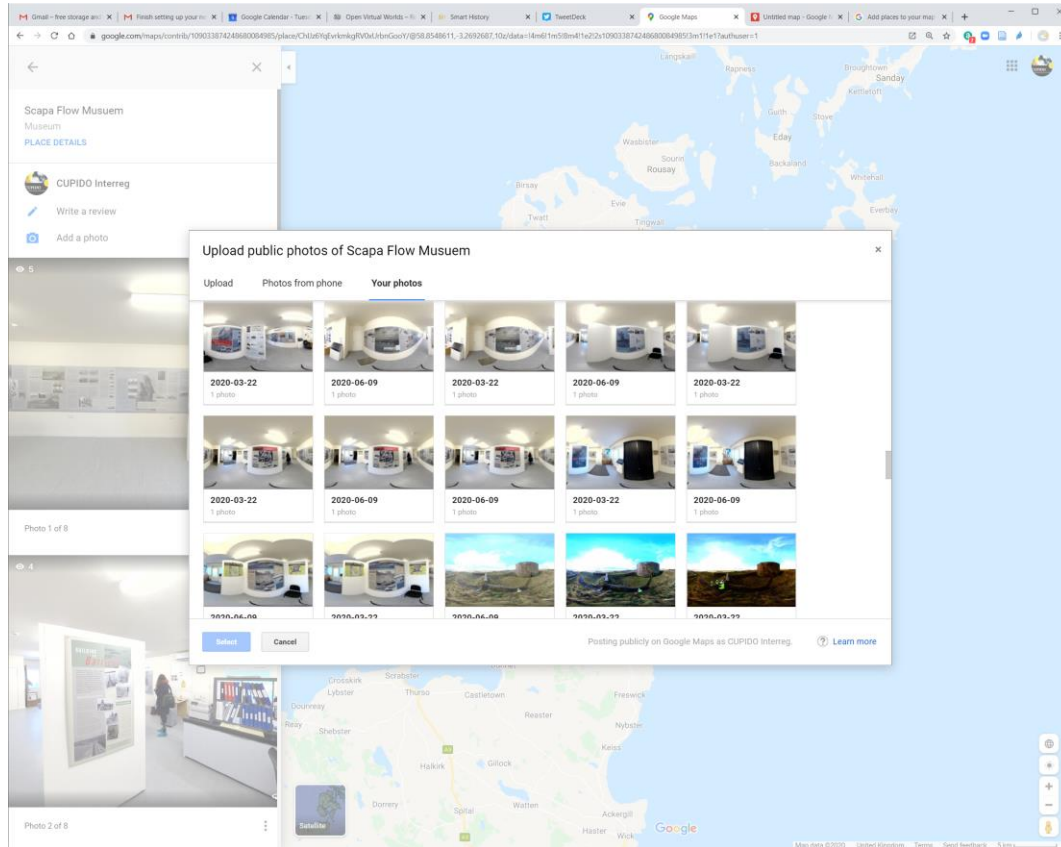


Google Maps Overview

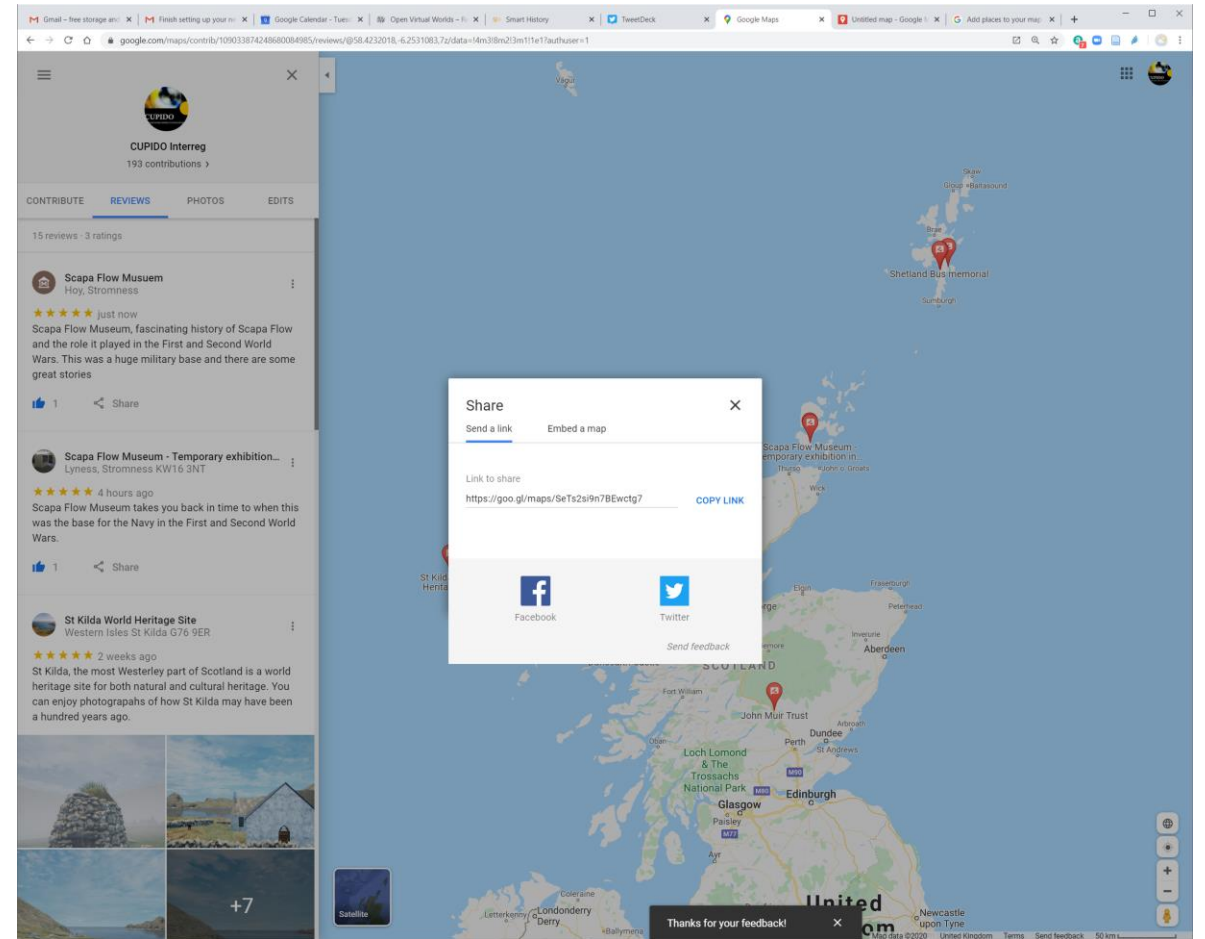
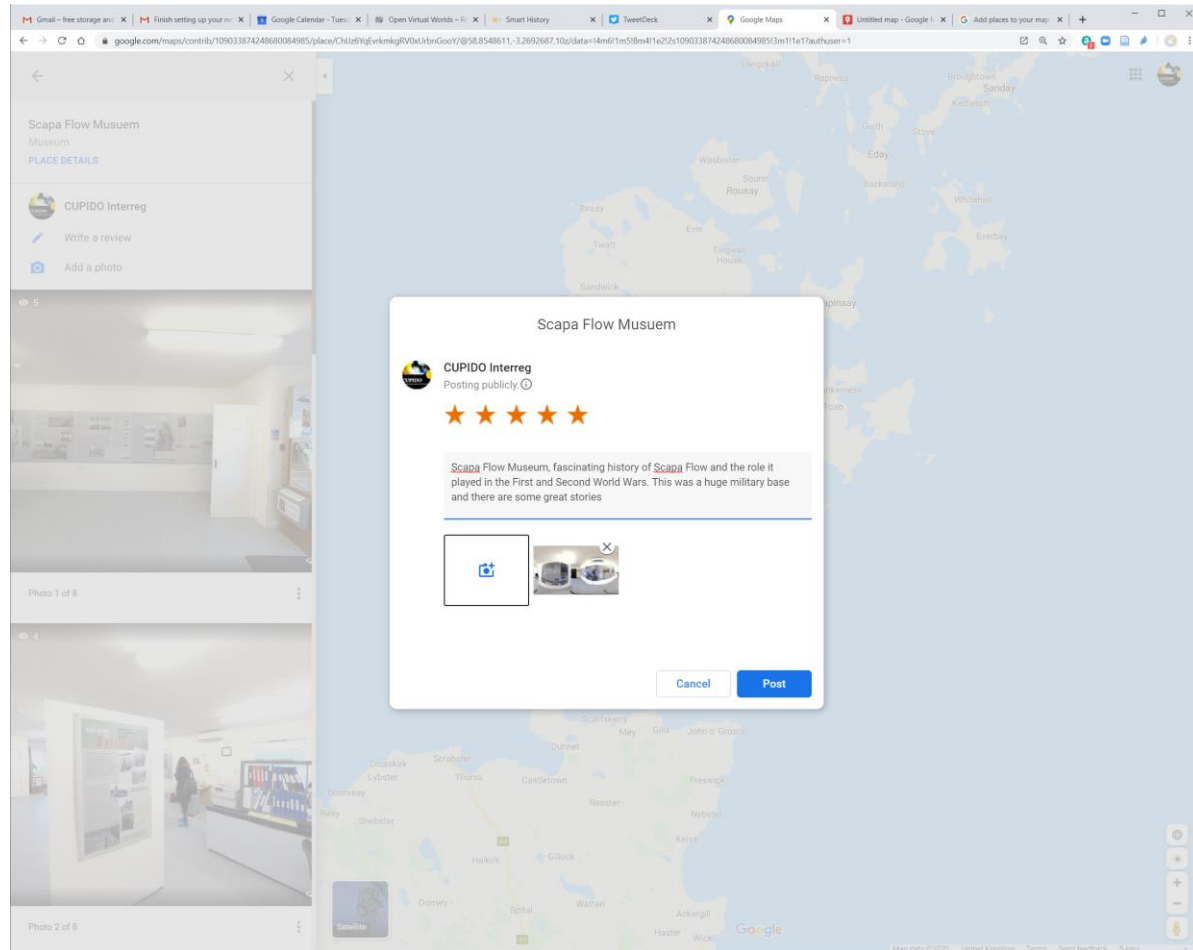
- Your Contributions
 - Add photos
 - Write reviews
 - Edit places
 - Add places
- Your Places
 - Lists
 - Maps



Add a photo



Write a review






Photo 5 of 11



Photo 6 of 11



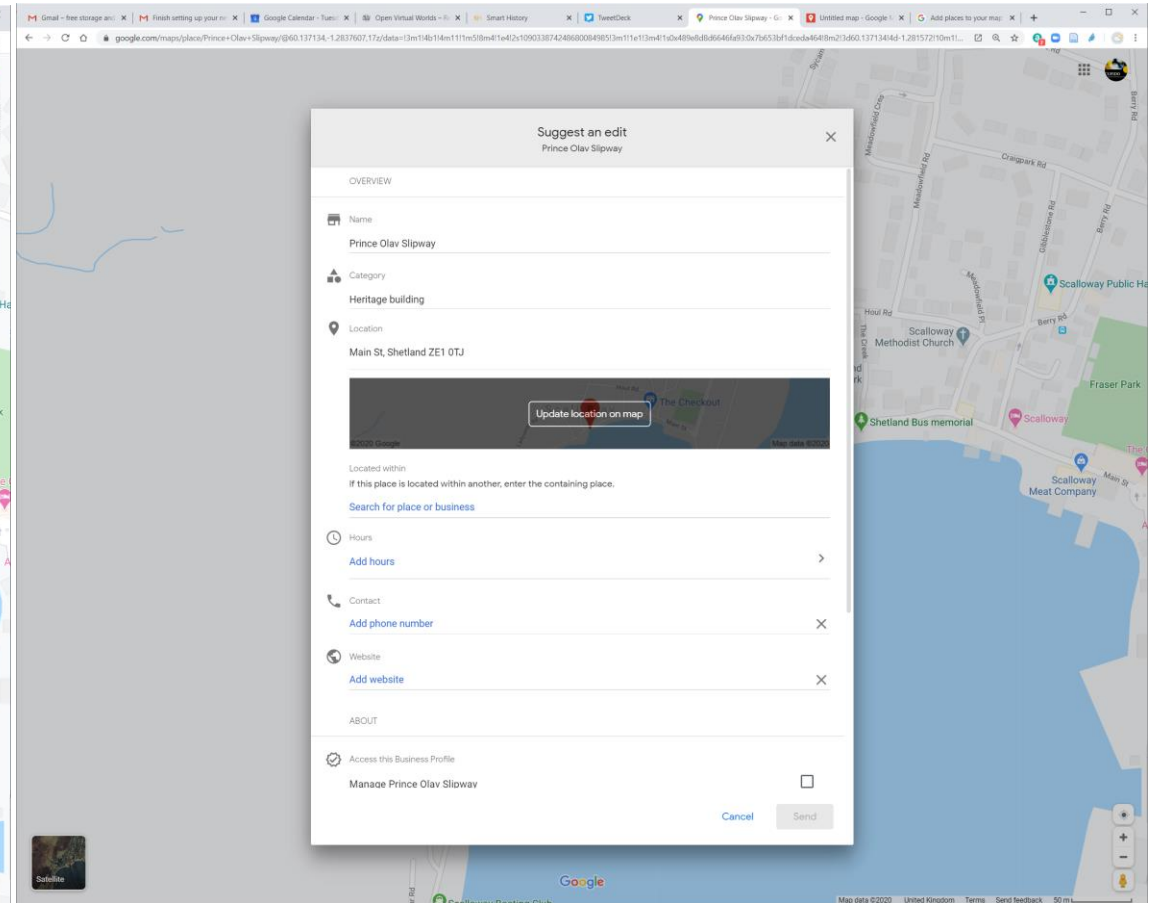
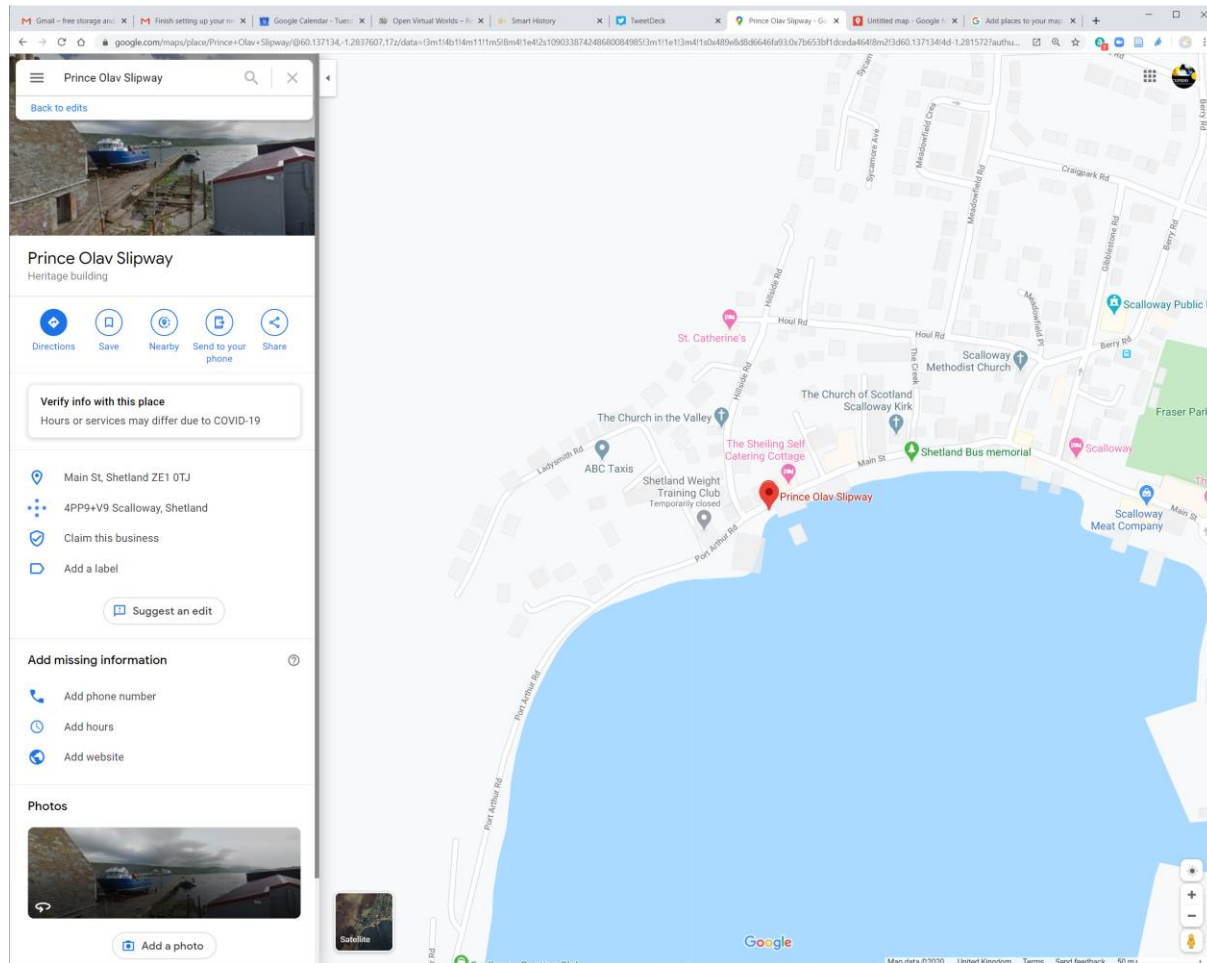
Photo 7 of 11



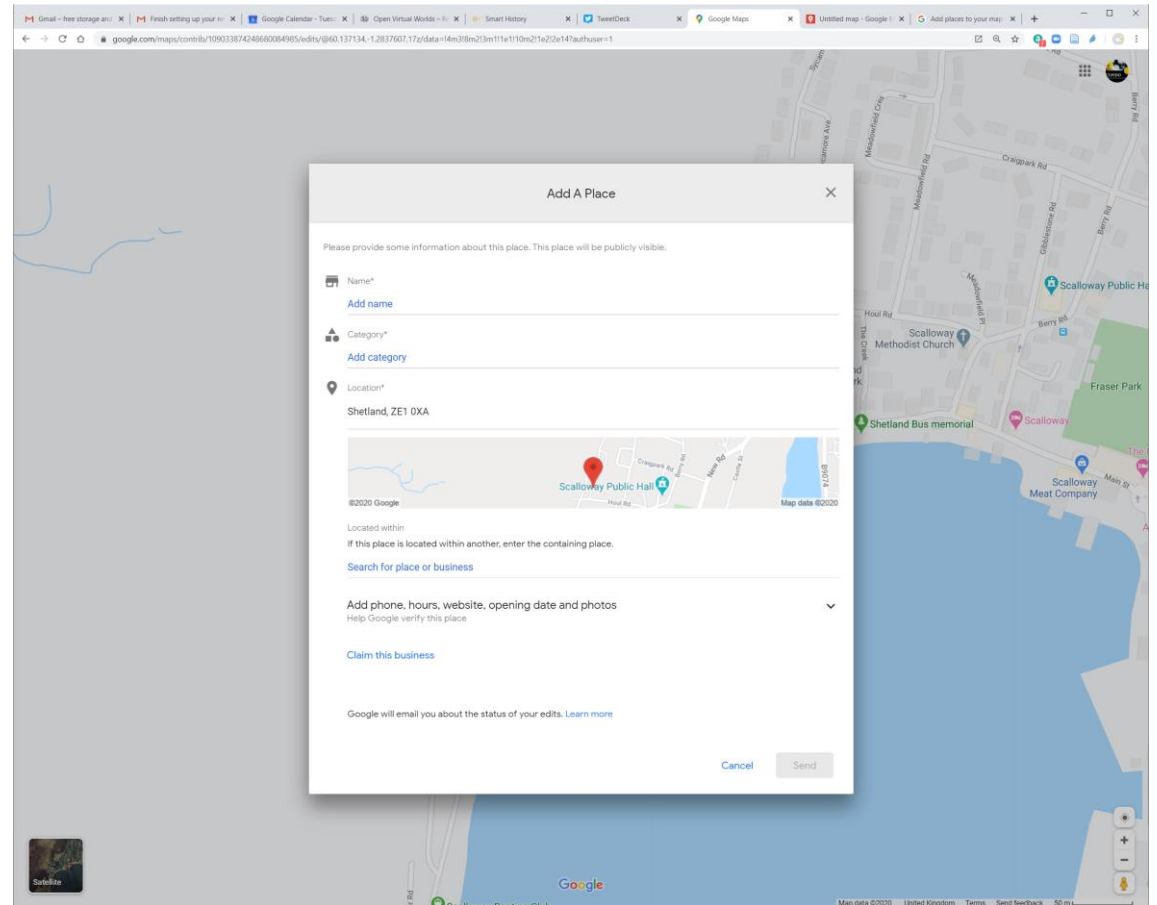
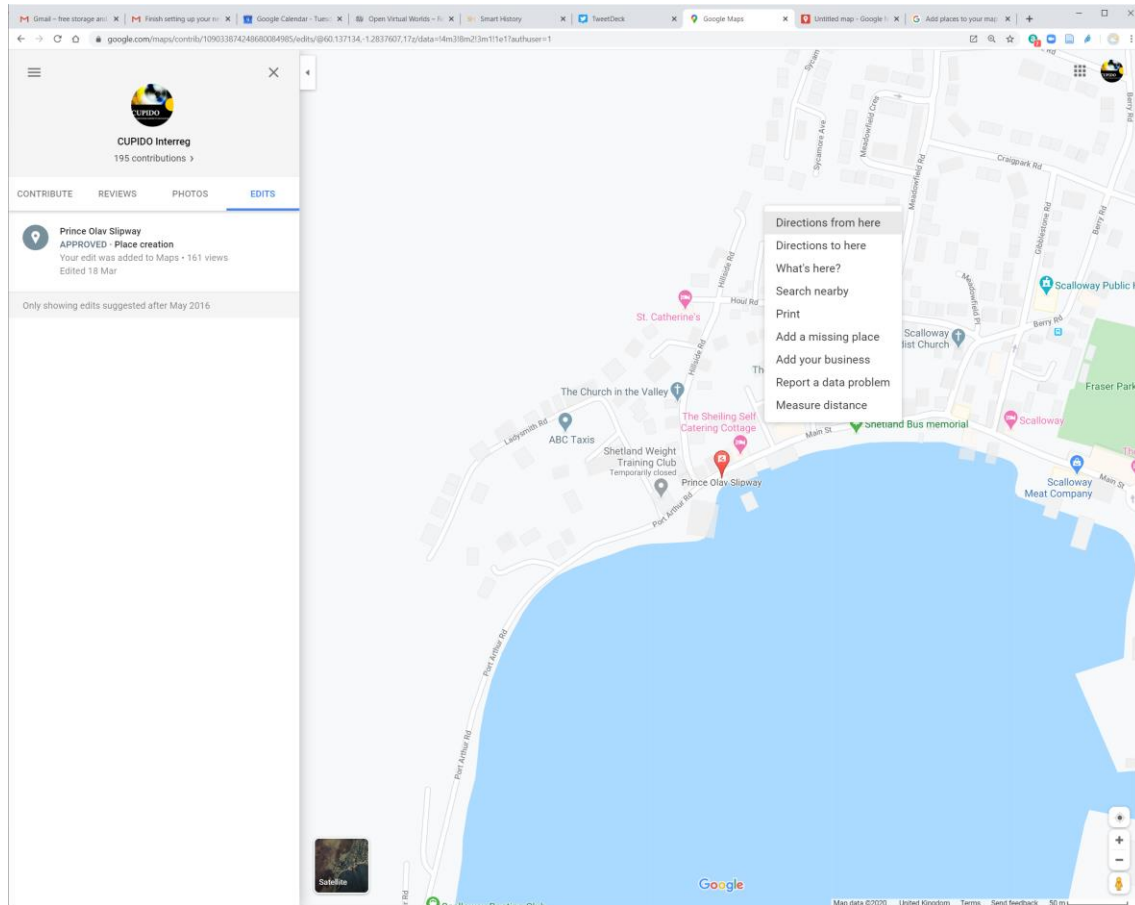
Reviews

- Write a review
- Get friends to write reviews

Edit a place



Add a place



← Edit list ×

List name

Expo North

10/40

List description

An upcoming conference

27/400

Places

+ ADD A PLACE

Highlands and Islands Enterprise

An Lóchran, Inverness Campus, 10 A9, Inverness IV2 5NB

Share something about this place

Highlands And Islands Enterprise

Alexander Ross House, Achintore Rd, Fort William PH33 6RQ

Share something about this place

Autosaving edits

Changes will be automatically saved

Map of Scotland and surrounding areas (England, Wales, Ireland, Isle of Man, etc.) showing major cities, roads, and geographical features. The map is centered on the Scottish Highlands and Islands. The Google Maps interface includes a search bar, a list of places, and a map data footer.

← Expo North

Shared · 0 places

An upcoming conference

Highlands and Islands Enterprise

4.0 ★★★★★ (4)

Business development service · Inverness

Open until 17:00

Hours or services may differ due to COVID-19

Highlands And Islands Enterprise

Government office · Fort William

Open until 17:00

Share

Expo North

An upcoming conference

Shared

Link to share

https://goo.gl/maps/TV6MpzDDosNYdaFr9

COPY LINK

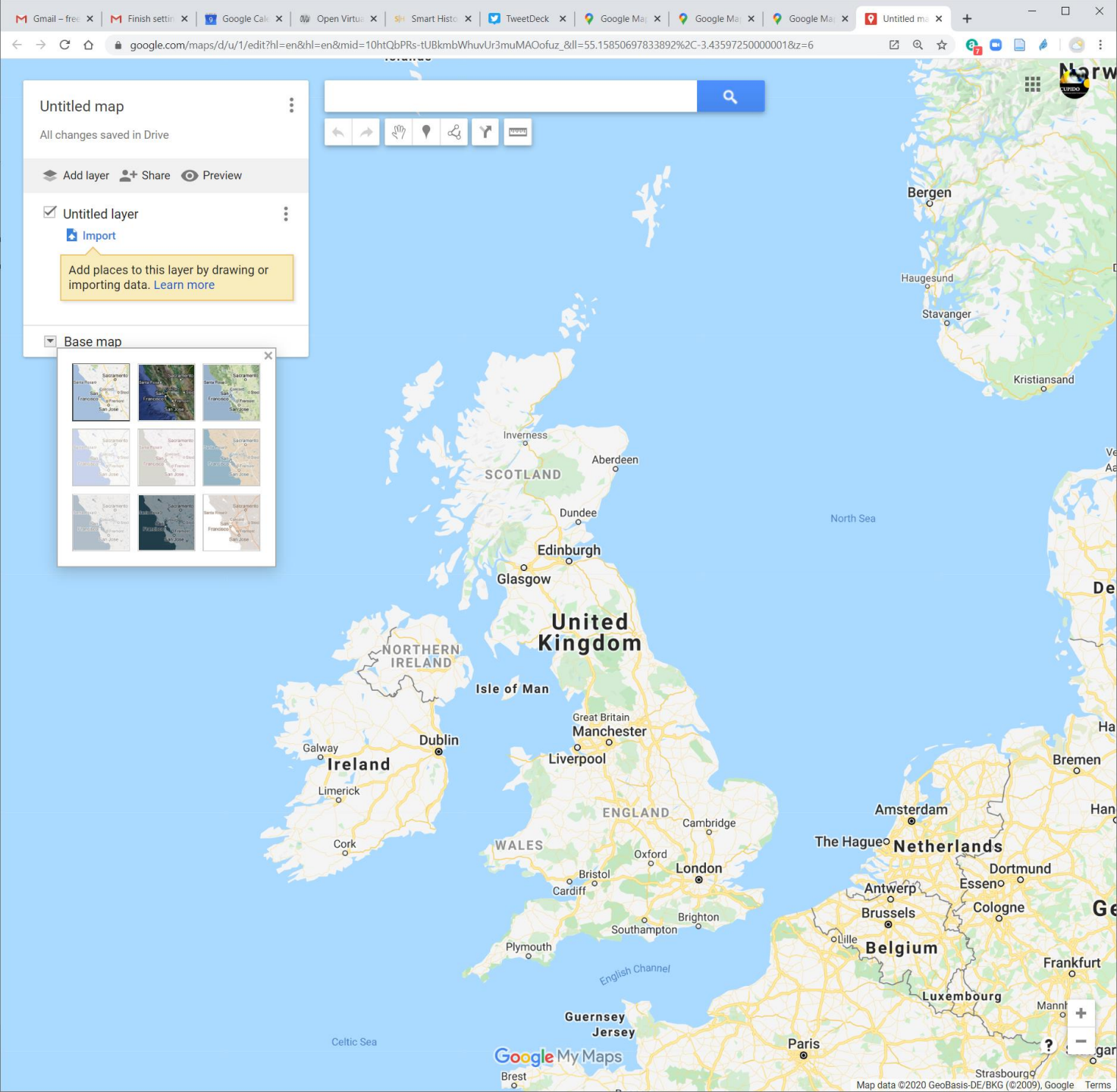
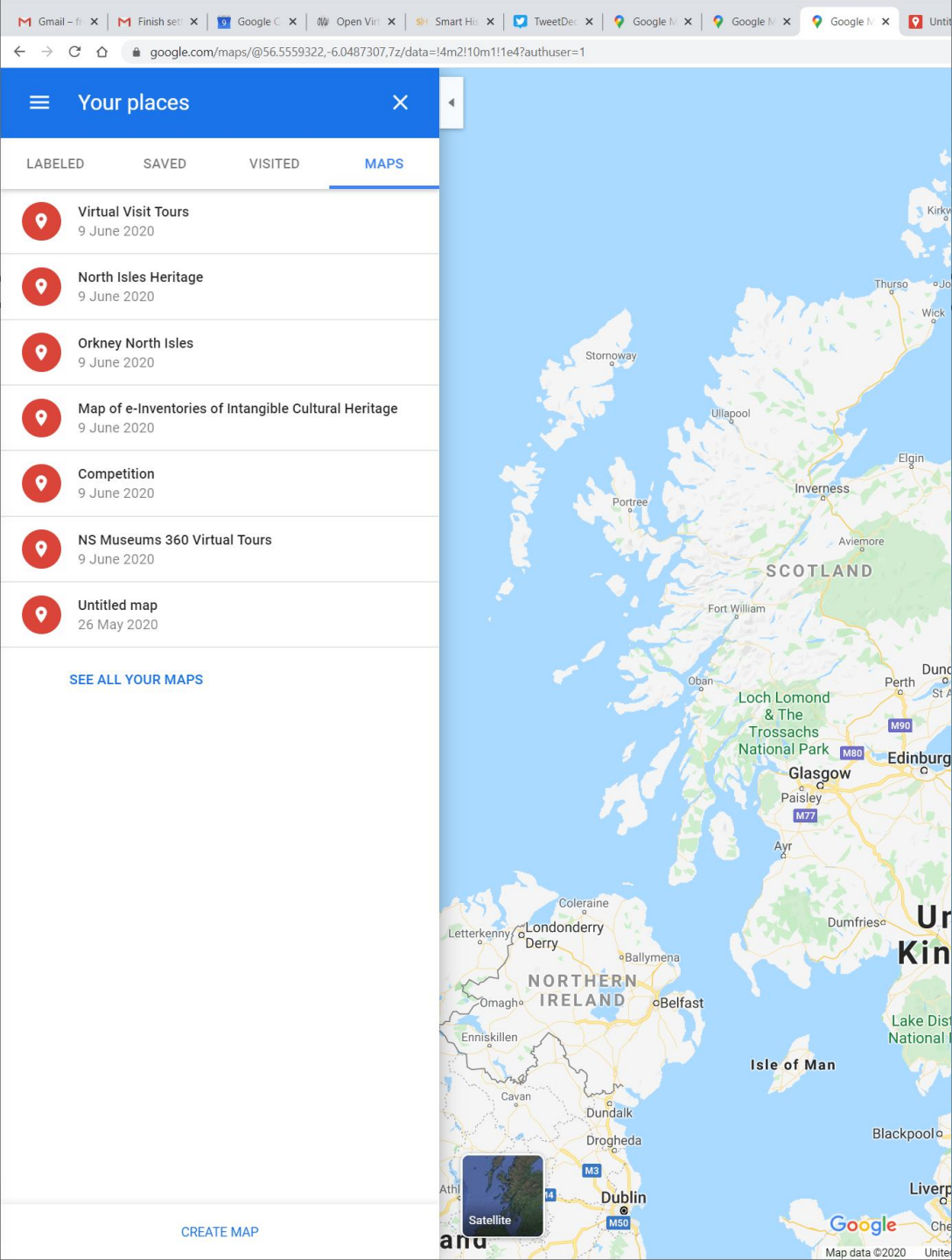
Your content will appear publicly in Google's services across the web with your profile name and photo. It must comply with Google's policies. [Read more](#)


Facebook

Twitter

Send feedback

Map of the United Kingdom and surrounding areas (Ireland, Isle of Man, etc.) showing major cities, roads, and geographical features. The map is centered on the English Midlands and South East. The Google Maps interface includes a search bar, a list of places, and a map data footer.





St Kilda World Heritage Site

CUPIDO Interreg

Street View - Apr 2020



CUPIDO

CUPIDO Interreg

184 contributions >

CONTRIBUTE

REVIEWS

PHOTOS

EDITS

165

27,426

Date ▾

St Kilda World Heritage Site

Western Isles St Kilda G76 9ER

962

796

613

269

833

238

159

190

344

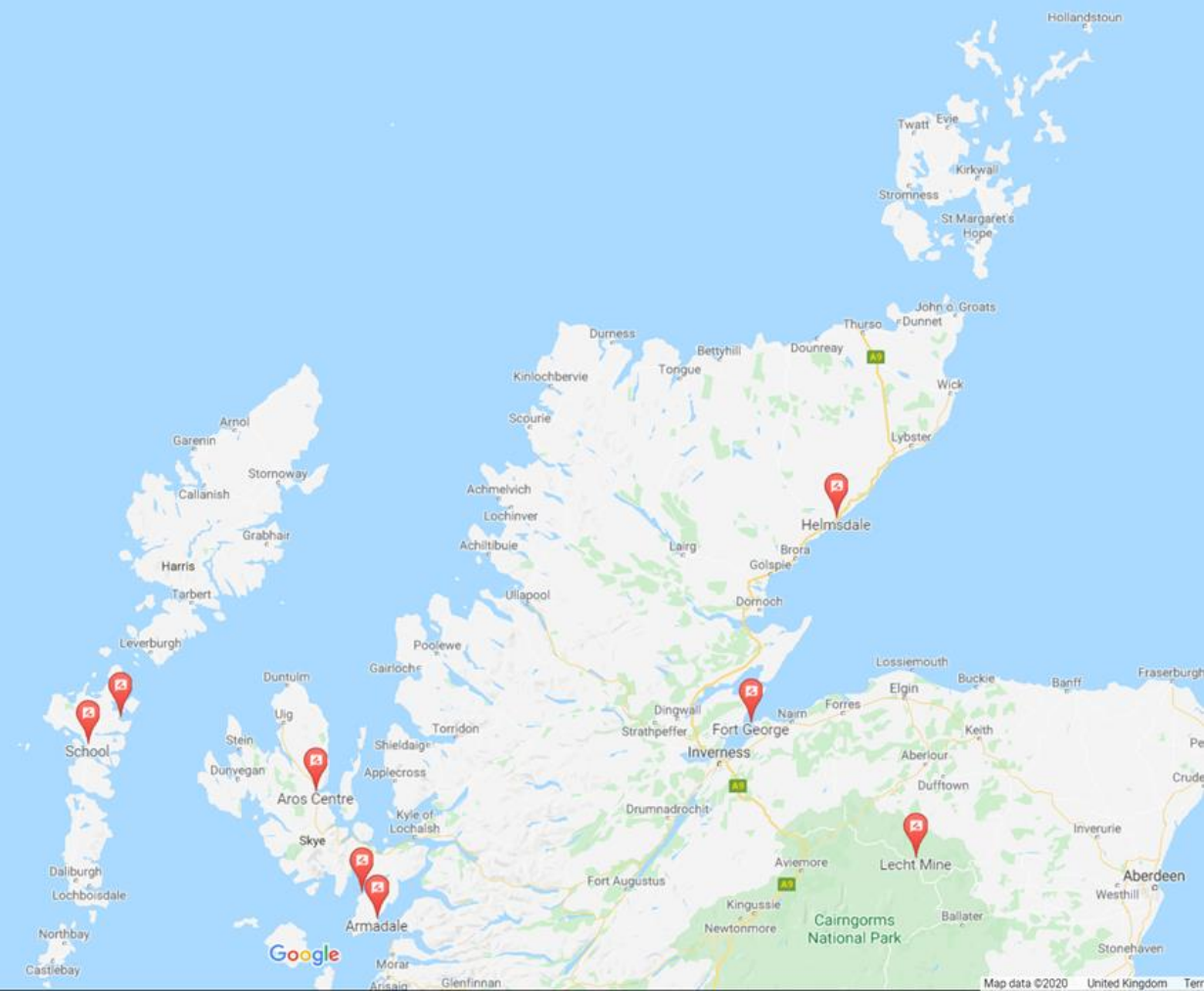
202

356

Map data ©2020 United Kingdom Terms Send feedback 20 km

Overview

- **Motivation and history**
- Mapping, visualisation and heritage
- Google Maps: Connecting
- Google Maps: Contributions
- Google Your Places
- **Street View**
- Openstreet maps
- Virtual Museum



CUPIDO

CUPIDO Interreg

195 contributions >

CONTRIBUTE

REVIEWS

PHOTOS

EDITS

Hoy, Stromness

3

6

5

6

8

6

6


6

6

Scapa Flow

Clay Loan, Kirkwall KW15 1QQ

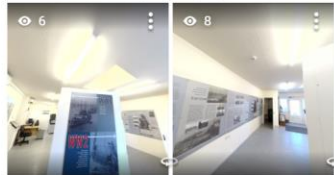

5



CUPIDO Interreg
195 contributions

[CONTRIBUTE](#) [REVIEWS](#) [PHOTOS](#) [EDITS](#)

Hoy, Stromness



Scapa Flow
Clay Loan, Kirkwall KW15 1QQ



Fair Isle



Images

— Street View ● Photo Sphere

Click highlighted areas to see images

Map data ©2020 United Kingdom Terms Send feedback 10 km

Street View




- [Download the Street View app](#)
- [Connect phone to computer](#)
- [Go to Camera icon](#)
- [Go to import](#)
- [Choose upto 25 images to import](#)
- [Go to Private](#)
- [Select images to upload](#)
- [Upload images](#)
- <https://support.google.com/maps/answer/7011737?hl=en-GB>



EU LAC Museums 3D

A map of participants in the EU LAC Museums 3D workshops.
34 views

All changes saved in Drive

 Add layer  Share  Preview

☒ EU LAC Museums 3D

 Sequence of numbers

- 1 Unst Heritage Centre
- 2 Unst Boat Haven
- 3 Bobby's Bus Shelter
- 4 Shetland Museum & Archives
- 5 Timespan
- 6 Taigh Chearsabhagh Museu...
- 7 The Wardlaw Museum
- 8 The Bell Pettigrew Museum
- 9 St Andrews Cathedral
- 10 Museu Nacional de Arqueolo...
- 11 Ecomuseu Municipal do Seix...
- 12 Ecomuseu Municipal do Seix...
- 13 Mundet
- 14 Extensão do Ecomuseu Mun...
- 15 Watermill Corroios Visitor ce...
- 16 Núcleo da Olaria Romana da ...
- 17 Praia do Portinho da Arrábida
- 18 Ponta dos Corvos
- 19 Museu Municipal de Arqueol...
- 20 Cortes de Pallás
- 21 Ayuntamiento de Cortes de ...
- 22 Fuente corbinet
- 23 Cascada San Luis

